## Annex A

# Joint Minerals and Waste Plan (JMWP) Relevant Policies

The JMWP polices are taken from the Publication Draft November 2016, Addendum of Proposed Changes to Publication Draft July 2017 and the Schedule of Additional Changes and Draft Main Modifications to the Publication Draft

Policy M01: Broad geographical approach to supply of aggregates

Policy M16: Key spatial principles for hydrocarbon development

Policy M17: Other spatial and locational criteria applying to hydrocarbon development

Policy M18: Other specific criteria applying to hydrocarbon development

Policy D01: Presumption in favour of sustainable minerals and waste development

Policy D05: Minerals and Waste Development in the Green Belt


Policy D06: Landscape







# Minerals and Waste Joint Plan



# **Publication Draft**

November 2016

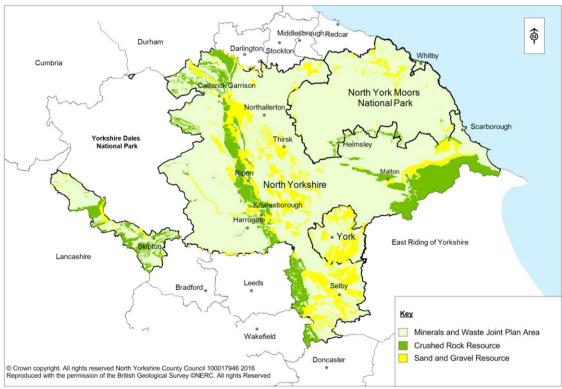


Figure 9: Aggregate resources in Plan area

- 5.4 Crushed rock resources in the Plan area typically comprise three main types:
  Carboniferous limestone, which occurs in the north around the Scotch CornerLeyburn area in Richmondshire and Craven in the west; Magnesian limestone, which occurs as a narrow band running north-south through the central part of the area; and Jurassic limestone, which occurs around the fringes of the Vale of Pickering and the North York Moors National Park in the east of the area. Small amounts of chalk have previously been produced but working has now stopped. There are no crushed rock resources in the City of York.
- 5.5 Substantial resources and permitted reserves of crushed rock exist within Areas of Outstanding Natural Beauty (Howardian Hills and Nidderdale AONBs respectively) and resources also exist in the southern part of the North York Moors National Park. However, as with sand and gravel, national policy encourages the maintenance of crushed rock landbanks from outside National Parks and AONBs, as far as practicable.

# Policy M01: Broad geographical approach to supply of aggregates

The Plan area outside the North York Moors National Park, the Areas of Outstanding Natural Beauty and the City of York will be the main focus for extraction of aggregate (sand and gravel and crushed rock). Exceptions to this principle will be made for:

- 1) In the National Park and Areas of Outstanding Natural Beauty, the extraction of crushed rock aggregate where it is incidental to and would not compromise the supply of building stone extraction as the primary activity, and where the removal of crushed rock from the site will not compromise the high quality reclamation and afteruse of the site.
- 2) In the Areas of Outstanding Natural Beauty, the extension of time for the extraction of remaining permitted reserves at existing quarries and/or the limited lateral extension or deepening of existing quarries where necessary to

help ensure continued operation of the site during the Plan period. Any proposals in these areas will need to demonstrate a particularly high standard of mitigation of any environmental impacts including, where practical, enhanced mitigation and higher-quality site reclamation compared with that required by the existing permission/s. Where proposals are considered to comprise major development the test for major development in Policy D04 will also need to be satisfied.

3) In the City of York area, the small scale extraction of sand and gravel where this is consistent with safeguarding the historic character and setting of the City.

**Main responsibility for implementation of policy**: NYCC, CYC, NYMNPA and Minerals Industry

# Key links to other relevant policies and objectives

M02, M03, M05, M07, M08, M09, M10, D01, D02, D03, D04, Objectives 6, 7, 9 D05, D06, D07, D08, D09, D10, D11, D12

Monitoring: Monitoring indicator 1 (see Appendix 3)

# **Policy Justification**

- 5.6 Due to a combination of resource availability issues and environmental constraints, it is expected that the NYCC area will be the main focus for aggregates working over the Plan period. However, there may be limited circumstances where it would be appropriate to support aggregates extraction in other parts of the Plan area.
- 5.7 Although extraction has taken place until relatively recently there are now no existing permitted aggregates quarries in the National Park. Further working would therefore involve opening a new quarry. It is not considered that there is sufficient justification for such development, taking into account the substantial permitted reserves elsewhere in the Plan area, as well as national policy, which supports the maintenance of landbanks of aggregate from outside National Parks as far as practical.
- Although Areas of Outstanding Natural Beauty are also subject to a similar degree of national policy constraint, the AONBs in the Plan area contain a number of well-established crushed rock quarries, including Pateley Bridge Quarry in the Nidderdale AONB and a number of smaller quarries in the Howardian Hills AONB. It would not be appropriate to support large-scale new working in these areas during the Plan period, taking into account the availability of reserves and resources of crushed rock elsewhere in the Plan area. However, provision of support for the continuation of working at sites where existing time-limited permissions are due to expire during the Plan period yet reserves remain would help to ensure that local economic benefits, including local employment, are sustained, as well as maintain the site's contribution to the overall supply of aggregate. Similar benefits could also arise through the limited physical extension of quarrying at existing sites in the AONB where this is needed to enable the site to continue its' existing role in supply.
- 5.9 Where a time extension or additional extraction through lateral extensions or deepening are proposed, a very high degree of protection of the environment should be demonstrated and, preferably, a better quality of mitigation and site reclamation secured compared with that required by the existing permission/s. This is necessary to reduce the overall impact of such development on these highly protected areas. It is unlikely that proposals involving an increase in rate of output compared with the previous position would be supported under this policy. National policy does not

preclude major development from taking place in protected areas. However, proposals need to be considered against the requirements for major development which state that exceptional circumstances need to be shown and that it can be demonstrated they are in the public interest. Although the term 'major development' is not defined in the context of the national policy test, it is likely that most proposals for extensions to aggregates quarries in the National Park and AONBs will need to be subject to the test, as set out in Policy D04 of the Plan.

5.10 There is no recent history of aggregates extraction in the City of York area but evidence suggests that some sand and gravel resources (mainly building sand) are present, particularly in the north. Resources in this area are subject to a substantial number of environmental and physical constraints and it is considered that the potential to identify suitable resources for development is relatively low. No proposals have come forward from industry in response to calls for sites. However, provision of support in principle for small-scale extraction would be appropriate to deliver a local contribution to supply, subject to suitable proposals coming forward. The emerging York Local Plan identifies a range of criteria which would need to be met by any proposals for working in the City of York area and any proposals would also need to comply with the development management policies in the Joint Plan.

# Scale of provision of sand and gravel over the Plan period

- 5.11 A North Yorkshire sub-regional Local Aggregates Assessment (LAA) has been produced in partnership by North Yorkshire County Council, City of York Council and the North York Moors and Yorkshire Dales National Park Authorities and provides an important source of evidence on supply of, and potential future requirements for, sand and gravel.
- 5.12 The evidence indicates that demand for sand and gravel worked in the Plan area is likely to continue and may increase over recent historic levels. Pressure for growth and development generates demand for aggregate minerals, including sand and gravel. The Plan area has traditionally been a major supplier of sand and gravel. Information about relevant future supply and demand factors for sand and gravel has been included in the Local Aggregates Assessment for the North Yorkshire Subregion, which will be updated regularly. In order to ensure that an adequate supply can be maintained, significant additional resources of sand and gravel will need to be made available for working in the Plan area, in line with the level of demand forecasted in the LAA.

# Policy M02: Provision of sand and gravel

Total provision for sand and gravel over the 15 year period 1<sup>st</sup> January 2016 to 31<sup>st</sup> December 2030 will be 36.6 million tonnes, at an equivalent annual rate of 2.44 million tonnes.

Additional provision shall be made, through a mid-term review of provision in the Plan, if necessary to maintain a landbank of at least 7 years for sand and gravel at 31 December 2030 based on an annual rate of provision to be determined through the review.

**Main responsibility for implementation of policy:** NYCC, CYC, NYMNPA and Minerals Industry

Key links to other relevant policies and objectives

M01, M03, M04, M07, M08, M10, M11, S01, D01 Objective 5

**Monitoring:** Monitoring indicator 2 (see Appendix 3)

5.118 Planning guidance and case law makes clear that Minerals Planning Authorities do not need to carry out their own assessments of potential impacts which are controlled by other regulatory bodies. It states that they can determine applications having considered the advice of those bodies without having to wait for the other approval processes to be concluded.

#### **Definitions**

- 5.119 To ensure that the local policy approach to hydrocarbon development is as clear as it can be, it is helpful to define some key words and concepts that will be used by the Mineral Planning Authorities when implementing the Joint Plan:
  - a) 'Hydrocarbon development' includes all development activity associated with exploring, appraising and/or producing hydrocarbons (oil and gas), including both surface and underground development.
  - b) 'Surface hydrocarbon development' and 'surface proposals' includes use and/or development of the land surface for the purposes of the exploring, appraising and/or producing hydrocarbons.
  - c) 'Sub-surface hydrocarbon development' and 'sub-surface proposals' includes development taking place below the ground surface for the purposes of exploring, appraising and/or producing hydrocarbons.
  - d) 'Conventional hydrocarbons' include oil and gas found within geological 'reservoirs' with relatively high porosity/permeability, extracted using conventional drilling and production techniques.
  - e) 'Unconventional hydrocarbons' include hydrocarbons such as coal bed and coal mine methane and shale gas, extracted using unconventional techniques, including hydraulic fracturing in the case of shale gas, as well as the exploitation of in situ coal seams through underground coal gasification.
  - f) For the purposes of the Plan 'hydraulic fracturing' includes the fracturing of rock under hydraulic pressure regardless of the volume of fracture fluid used.
  - g) In planning terms it is important to distinguish between:
    - i) the use of unconventional techniques to extract hydrocarbons, such as hydraulic fracturing, underground coal gasification and coal bed methane extraction; and:
    - ii) the use of more conventional, less complex drilling and production techniques to extract hydrocarbons.

# Policy M16: Key spatial principles for hydrocarbon development

Hydrocarbon development of the types identified below should be located in accordance with the following principles:

a)

- exploration, appraisal and production of conventional hydrocarbons, without hydraulic fracturing;
- exploration for unconventional hydrocarbons, without hydraulic fracturing:

Proposals for these forms of hydrocarbon development will be permitted in

locations where they would be in accordance with Policies M17 and M18 and, where relevant, part d) of this Policy.

b)

- Exploration, appraisal and production of conventional hydrocarbons, involving hydraulic fracturing;
- Exploration for unconventional hydrocarbons, involving hydraulic fracturing;
- Appraisal and/or production of unconventional hydrocarbons (other than coal mine methane):
- i) Surface proposals for these forms of hydrocarbon development will only be permitted where they would be outside the following designated areas: National Park, AONBs, Protected Groundwater Source Areas, the Fountains Abbey/Studley Royal World Heritage Site and accompanying buffer zone, Scheduled Monuments, Registered Historic Battlefields, Grade I and II\* Registered Parks and Gardens, Areas which Protect the Historic Character and Setting of York, Special Protection Areas, Special Areas of Conservation, Ramsar sites and Sites of Special Scientific Interest.
- ii) Sub-surface proposals for these forms of hydrocarbon development, including lateral drilling, underneath the designations referred to in i) above, will only be permitted where it can be demonstrated that significant harm to the designated asset will not occur. Where lateral drilling beneath a National Park or AONBs is proposed for the purposes of appraisal or production, this will be considered to comprise major development and will be subject to the requirements of Policy D04.
- iii) Surface and sub-surface proposals for these forms of hydrocarbon development will also be required to be in accordance with Policies M17 and M18. Surface proposals will also, where relevant, need to comply with Part d) of this Policy.

#### c) Coal mine methane:

Proposals for production of coal mine methane resources will be supported where any surface development would be located on industrial or employment land or within the developed surface area of existing or former coal mining sites.

- d) All surface hydrocarbon development:
  - i) Where proposals for surface hydrocarbon development fall within a National Park or an AONB or associated 3.5km buffer zone identified on the Policies map, or is otherwise considered to have the potential to cause significant harm to a National Park and/or AONB, applications must be supported by a detailed assessment of the potential impacts on the designated area/s. This includes views of and from the associated landscapes from significant view points and an assessment of the cumulative impact of development in the area. Permission will not be granted for such proposals where they would result in unacceptable harm to the special qualities of the designated area/s or are incompatible with their statutory purposes in accordance with Policy D04.
  - ii) Surface hydrocarbon development will only be permitted where the undeveloped character of defined Heritage Coast will be protected.
- e) Conversion of well pads and wells for further or alternative forms of hydrocarbon development:

Where proposals are brought forward for the conversion of an exploration well pad or individual well to one to be used for appraisal and/or production purposes, or for the conversion of a well pad or individual well used for conventional hydrocarbons to one to be used for unconventional hydrocarbons, such proposals shall be subject to the spatial principles set out in this Policy as relevant.

Main responsibility for implementation of policy: NYCC , NYMNPA, CYC and District and Minerals industry			
Key links to other relevant policies and objectives			
M17, M18, D01, D02, D03, D04, D05, D06, D07, D08, D09,	Objectives 5, 6, 9, 10,		
D10, D11, D12	12		
Monitoring: Monitoring indicator 16 (see Appendix 3)			

# **Policy Justification**

- 5.120 In December 2015 a substantial number of new PEDLs were announced, covering significant areas of Hambleton, Ryedale and Scarborough Districts, including areas within the North York Moors National Park and Howardian Hills AONB, as well as parts of the City of York and Selby District. It is expected that this announcement will lead to a new round of exploration activity in the area. A key difference compared with earlier activity is that there is expected to be a focus on shale gas as a target for exploration and, potentially, appraisal and development, in line with the Government's objective of stimulating commercial interest in this resource. Whilst a number of activities associated with shale gas development are similar to those associated with conventional hydrocarbons development, including the need for construction of a well pad and the operations involved in initial drilling of a well, there are also a number of significant differences. Examples include the potential for increased activity associated with the fracturing operations themselves, the expectation of the need to drill a number of horizontal wells from one or more well pads, the potential for high noise levels during periods of hydraulic fracturing activity. and increased traffic movements as a result of the need to bring in additional materials or water and remove waste materials. Other forms of unconventional hydrocarbons, particularly Underground Coal Gasification and coal bed methane, can also give rise to a need for substantial development activity at the surface as a result of the processes involved, particularly at appraisal or production stages.
- 5.121 The NPPF indicates that great weight should be given to conserving landscape and scenic beauty in National Parks and AONBs, which have the highest status of protection in relation to landscape and scenic beauty. The Infrastructure Act 2015 has introduced a ban on hydraulic fracturing activity taking place anywhere at a depth less than 1000m below the ground surface. The Government has also set out through secondary legislation to the Infrastructure Act, which came into force on 6 April 2016<sup>13</sup>, that high volume hydraulic fracturing<sup>14</sup> will not be supported beneath National Parks, AONBs, protected groundwater source areas and World Heritage sites, unless it would take place at a depth in excess of 1,200m below the surface. These controls do not remove the potential for lateral hydraulic fracturing at a greater depth under the National Park, AONBs or other protected areas, from surface locations beyond their boundary, or expressly prevent the possibility of surface

<sup>&</sup>lt;sup>13</sup> The Onshore Hydraulic Fracturing (Protected Areas) Regulations 2016

<sup>&</sup>lt;sup>14</sup> For the purposes of the Plan the term 'high volume hydraulic fracturing' has the same definition as 'associated hydraulic fracturing', as defined via the Infrastructure Act 2015 (i.e. more than 1,000m<sup>3</sup> of fracture fluid per frack or 10,000m<sup>3</sup> overall).

development for the purposes of shale gas development, or development for other forms of unconventional hydrocarbons, in these areas. When considering the potential impact of a development on the special qualities of a National Park or AONB, reference to their special qualities can be found in the relevant management Plan for the area. Whilst the specific qualities relevant to each protected landscape may differ from one another, they will all include qualities relating to landscape and views, tranquillity, biodiversity and geodiversity and rare species and heritage, and it is the combination of these qualities that led to these areas being designated and protected as National Parks and AONBs. As such, development which would result in significant harm to the special qualities of a National Park or AONB will generally be resisted.

- 5.122 While the Infrastructure Act 2015 and secondary legislation address hydraulic fracturing which occurs underground, the Government has also consulted on further restrictions, in the form of a prohibition on high-volume hydraulic fracturing operations from being carried out from new or existing wells drilled at the surface in certain specified areas, although they are not yet in force. As proposed, the restrictions would apply to surface development for unconventional hydrocarbons involving high volume hydraulic fracturing but not to conventional hydrocarbons development, or development for unconventional hydrocarbons which do not require high volume hydraulic fracturing. The areas proposed for protection through this means are National Parks, AONBs, World Heritage Sites, Groundwater Source Protection Zone 1, SSSIs, Natura 2000 sites (SPAs and SACs) and Ramsar sites. Although these areas all benefit from strong national planning policy protection in their own right, the proposed restrictions would not, in themselves, constitute planning policy as they are proposed to be implemented through the oil and gas licensing regime.
- 5.123 The net effect of the existing restrictions would be to prevent subsurface development involving high-volume hydraulic fracturing at a depth of less than 1,000m below the surface anywhere in the Plan area, and at a depth of less than 1,200m below the surface in some highly protected areas (as indicated in para. 5.121). However, a range of other important types of designation would not be subject to similar legislative protection. Furthermore, whilst the proposed surface restrictions would provide protection to a range of important designations, albeit not as a matter of planning policy, there are other types of sensitive areas that would not receive equivalent protection.
- 5.124 An additional consideration is that the new Regulations and proposed surface protections would only apply to high volume hydraulic fracturing whereas in terms of land use and the potential for impacts on the environment, local amenity and other relevant matters, impacts could occur at lower levels of activity. It is therefore not considered appropriate to distinguish in the Policy between high-volume hydraulic fracturing and fracking involving lower volumes of fracture fluid. Similarly, it is considered that where hydraulic fracturing is proposed for the purposes of supporting the production of conventional gas resources, this should be subject to the same policy approach that is applied to hydraulic fracturing for unconventional gas, as the range of issues and potential impacts are likely to be similar.
- 5.125 In view of the limited protection provided by existing and proposed legislation, as well as current uncertainty about the potential scale and geographical distribution of any commercial gas production that may be sought by industry, it is considered important that a comprehensive range of key environmental and other designations in the Plan

<sup>&</sup>lt;sup>15</sup> As an example, the recently permitted hydraulic fracturing activity at the KM8 well site in North Yorkshire involves 5 separate fracks, only one of which would exceed the 1,000m<sup>3</sup> threshold.

area are afforded an appropriate degree of protection as a matter of local planning policy. This would help provide a clear, robust and consistent local approach by ensuring that their protection is incorporated within the statutory development plan. Such an approach acknowledges the very important contribution made by these designations to the overall character of the Plan area, the quality of its environment and its attractiveness to both residents and visitors. The development management policies in Chapter 9 of the Joint Plan, including Policies D04, D05, D06, D07, D08 and D09, also provide specific policy protection for these and other assets, and will need to be taken into account as relevant in the determination of planning applications. This includes the need to take account of any Impact Risk Zones identified by Natural England for SACs, SPAs, Ramsar sites and SSSSIs, via the requirements of Policy D07 Biodiveristy and geodiversity and impacts on the historic environment through the requirements of Policy D08 where relevant forms of surface or underground hydrocarbon development are proposed. Policy D11 also sets out requirements relating to the sustainable design, construction and operation of development, including minimisation of greenhouse gas emissions, consumption of water and generation of waste amongst other matters, in order to further reduce potential adverse impacts.

- 5.126 Mining operations and drilling at any depth would constitute "development" as defined in the Town and Country Planning Act 1990 ("development" means the carrying out of building, engineering, mining or other operations in, on, over or under land, or the making of any material change in the use of any buildings or other land). Where horizontal drilling beneath a National Park is proposed from a location outside the Park, a 'straddling' application to both mineral planning authorities will be required. As the sub-surface protections in the Infrastructure Act and the Onshore Hydraulic Fracturing (Protected Areas) Regulations only refer to high-volume hydraulic fracturing, it is considered that the starting point in local policy is that all applications for appraisal or production of unconventional hydrocarbons within the National Park and AONBs will be considered as major development and should be steered away from these highly protected areas. Further details on how proposals are assessed in terms of the major development test are set out in Policy D04.
- 5.127 A key factor leading to designation of an area as a National Park or Area of Outstanding Natural Beauty is the quality of its landscape. These areas benefit from a very high degree of protection in national policy, which states that major development within them should be refused unless there are exceptional circumstances and the development would be in the public interest. National Parks and AONBs are very important in contributing to the overall environmental quality, distinctive character and rural economy of the Plan area, yet substantial areas of PEDLs are located in them. In some cases, development outside a National Park or AONB could have an impact on its setting, and conflict with the statutory purposes of its designation. A particular consideration is whether the scale, nature and location of a proposed development would detract from the special qualities of the designated area. Tall elements of surface hydrocarbons development, such as drill rigs associated with exploration and appraisal, or production wells, may typically be 35-40m in height. Such equipment may only be present on site for relatively short periods, or potentially a number of months, or intermittently. However, where they would be located in close proximity to National Parks or AONBs, they have the potential to cause significant adverse impact on the setting of these important areas. This could include impact on important views to or from the National Park or AONB, or on the dark night skies typically associated with such areas as a result of the need for site lighting during 24-hour operations at some stages of development. Further justification for the protection of the setting of National Parks and AONBs is provided in paras. 9.26 and 9.27.

- 5.128 In order to ensure that National Parks and AONBs are provided with a degree of protection commensurate with their significance to the landscape and overall quality of the environment within the Plan area, proposals for surface hydrocarbons development within a 3.5km zone around a National Park or AONB should be supported by detailed information assessing the impact of the proposed development on the designated area, including views into and out from the protected area. This distance is based on typical planning practice relating to assessment of landscape and visual impact for EIA purposes, where it may be justified to 'screen out' consideration of a 35m tall and relatively linear structure beyond a distance of 3.5km from the receptor. Whilst it is considered that a 3.5km zone is likely to be adequate to ensure that, in the large majority of cases, the potential for significant impacts is identified and considered, there may be particular circumstances, for example as a result of the local topography, that mean that similar information will be required in respect of proposals beyond the 3.5km zone. Prospective applicants should seek advice from the relevant Mineral Planning Authority on this matter at pre-application stage.
- 5.129 Although the City of York is not protected in the same way as National Parks and AONBs, the historic character and setting of the City is a key reason for having designated the York Green Belt, one of only six cities in England where this reason applies, and the historic City as a whole does not benefit from any other specific national policy protection. The relatively flat and low lying landscape around York allows for long distance views of the Minster and other landmark buildings which are integral to the setting of the City. For these reasons, applicants will need to consider carefully the historic character and setting of the City when siting and designing proposals for surface hydrocarbons development within the City of York Green Belt. Where necessary, mitigation measures should be provided to prevent any unacceptable impact. Further details on the Green Belt can be found in Policy D05.
- 5.130 Areas of Heritage Coast have been defined in the Plan area. In these nationally defined non-statutory areas, local planning authorities are required to 'maintain the character of the undeveloped coast, protecting and enhancing its distinctive landscapes and improve public access to and enjoyment of the coast'. Such areas are therefore afforded a relatively high level of significance in national policy terms and it is appropriate to reflect this in the spatial approach.

# Policy M17: Other spatial and locational criteria applying to hydrocarbon development

- 1) Accessibility and transport
  - i) Hydrocarbon development will be permitted in locations with suitable direct or indirect access to classified A or B roads and where it can be demonstrated through a Transport Assessment that:
    - a) There is capacity within the road network for the level of traffic proposed and the nature, volume and routing of traffic generated by the development would not give rise to unacceptable impact on local communities<sup>16</sup>, businesses or other users of the highway or, where necessary, any such impacts can be appropriately mitigated for example by traffic controls, highway improvements and/or traffic routing arrangements; and
    - b) Access arrangements to the site are appropriate to the volume and

<sup>&</sup>lt;sup>16</sup> For the purposes of interpreting this and other Policies in the plan, the term local communities includes residential institutions such as residential care homes, children's homes, social services homes, hospitals and non-residential institutions such as schools.

- nature of any road traffic generated and safe and suitable access can be achieved for all users of the site, including the needs of nonmotorised users where relevant: and
- c) There are suitable arrangements in place for on-site manoeuvring, parking and loading/unloading.
- ii) Where access infrastructure improvements are needed to ensure that the requirements of i) a) and b) above can be complied with, information on the nature, timing and delivery of these should be included within the proposals.
- iii) Where produced gas needs to be transported to facilities or infrastructure not located at the point of production, including to any remote processing facility or the gas transmission system, this should be via underground pipeline, with the routing of pipelines selected to have the least practicable environmental or amenity impact. Where hydraulic fracturing is proposed, proposals should also be located where an adequate water supply can be made available without the need for bulk road transport of water.

## 2) Cumulative impact

- i) Hydrocarbon development will be permitted in locations where it would not give rise to unacceptable cumulative impact, as a result of a combination of individual impacts from the same development and/or through combinations of impacts in conjunction with other existing, planned or unrestored hydrocarbons development.
- ii) Well pad density and/or the number of individual wells within a PEDL area will be limited to ensure that unacceptable cumulative impact does not arise. Assessment of the contribution to cumulative impact arising from a proposal for hydrocarbon development will include (but not necessarily be limited to) consideration of:
  - a) The proximity of a proposed new well pad site to other existing, planned or unrestored well pads, and the extent to which any combined effects would lead to unacceptable impacts on the environment or local communities, including as a result of any associated transport impacts;
  - b) The duration over which hydrocarbon development activity has taken place in the locality and the extent to which any adverse impacts on the environment or local communities would be expected to continue if the development were to be permitted;
  - c) The sensitivity of the receiving environment, taking into account the nature and distribution of any environmental constraints, proximity to local communities, the availability of adequate access links to the highway network and the need to ensure a high standard of protection in line with other relevant policies in the Plan.
  - Where results from any earlier exploration and/or appraisal activity are available, proposals for production of unconventional hydrocarbons should include information on how the proposal is intended to fit within an overall scheme of production development within the PEDL area and should ensure as far as practicable that production sites are located in the least environmentally sensitive areas of the resource.
- iii) In order to reduce the potential for adverse cumulative impact, proposals for production of hydrocarbons will be supported in locations where beneficial use can be made of existing or planned supporting infrastructure including, where relevant, pipelines for transport of gas and/or water, facilities for the processing or generation of energy from

- extracted gas and overhead or underground power lines and grid connections which could serve the development.
- iv) Where development of new processing, power or pipeline infrastructure is required, consideration should be given to how the location and design of the development could facilitate its use for multiple well pads in order to reduce adverse cumulative impact. The Minerals Planning Authority will support co-ordination between operators and the development of shared infrastructure where this will help reduce overall adverse impacts from hydrocarbon development.
- v) New processing or energy generation infrastructure for hydrocarbons should, as a first priority, be sited on brownfield, industrial or employment land. Where it can be demonstrated that development of agricultural land is required, and subject first to other locational requirements in Policies M16 and M17, proposals should seek to utilise land of lower quality in preference to higher quality.

## 3) Local economy

Hydrocarbon development will be permitted in locations where a high standard of protection can be provided to environmental, recreational, cultural, heritage or business assets important to the local economy including, where relevant, important visitor attractions. The timing of short term development activity likely to generate high levels of noise or other disturbance, or which would give rise to high volumes of heavy vehicle movements, should be planned to avoid or, where this is not practicable minimise, impacts during local school holiday periods.

- 4) Specific local amenity considerations relevant to hydrocarbon development
  - i) Hydrocarbon development will be permitted in locations where it would not give rise to unacceptable impact on local communities or public health. Adequate separation distances should be maintained between hydrocarbons development and residential buildings and other sensitive receptors in order to ensure a high level of protection from adverse impacts from noise, light pollution, emissions to air or ground and surface water and induced seismicity, including in line with the requirements of Policy D02. Proposals for surface hydrocarbon development, particularly those involving hydraulic fracturing, within 500m of residential buildings and other sensitive receptors, are unlikely to be consistent with this requirement and will only be permitted in exceptional circumstances.
  - ii) Proposals should refer to any relevant data from baseline monitoring and other available information to ensure that a robust assessment of potential impacts is undertaken, and that comprehensive mitigation measures are proposed where necessary.
  - iii) Proposals involving hydraulic fracturing should be accompanied by an air quality monitoring plan and Health Impact Assessment.

Main responsibility for implementation of policy: NYCC , NYMNPA, CYC and District				
and Minerals industry				
Key links to other relevant policies and objectives				
M17, M18, I02, D01, D02, D03, D04, D05, D06, D07, D08,	Objectives 5, 6, 9, 10,			
D09, D10, D11, D12	12			
Monitoring: Monitoring indicator 17 (see Appendix 3)				

# **Policy Justification**

- 5.131 The exploration and appraisal phases of oil and gas development may generate a significant number of heavy vehicle movements, mainly in the early or final stages where drilling and associated equipment is being installed or removed, or during phases when hydraulic fracturing operations are taking place. This sometimes requires abnormal loads to be transported. Large parts of the Plan area, including the majority of the area covered by PEDLs, are highly rural with a relatively sparse network of main roads. Rural roads often pass through local communities and, in many cases, have not been constructed to take a large volume of heavy vehicle movements. It is therefore important to ensure that development is located where there is good access to suitable road networks. This can help to ensure that traffic movements on unsuitable roads are prevented, that the flow of traffic on the highway is not impeded and that highway safety is maintained. The main road network in the Plan area comprises A and B classified roads and development should be located where suitable access to these routes can be obtained without harming the amenity of local communities and businesses. Proposals should include a Transport Assessment to demonstrate how suitable access will be achieved. Where a requirement for improved access infrastructure is identified, proposals to deliver this should be provided as part of the Assessment, including through the use of formal agreements under section 106 of the Town and Country Planning Act 1990 or section 278 of the Highways Act 1980, where appropriate.
- 5.132 Where produced gas needs to be transported off-site to remote processing facilities or other infrastructure, pipelines are the most appropriate method in order to minimise the need for vehicle movements and their associated impacts. As pipeline construction can itself give rise to adverse impacts, it is important that the need for new infrastructure is minimised and sharing of infrastructure is supported under part 2) iv) of this Policy. Where new pipelines are required, routes which seek to minimise any impacts on the environment or local amenity should be selected, recognising that there are a range of factors which can impact on this, including land ownership and economic factors as well as environmental constraints. Impacts from vehicle movements can be reduced by ensuring that development such as hydraulic fracturing, involving large volumes of water, is located where water can be supplied by means such as pipeline or directly from a suitable local source, without the need for road transport. This can be further supported by encouraging re-use or recycling of water where practicable and this is addressed in Policy M18.
- 5.133 The nature of hydrocarbon operations, particularly for unconventional hydrocarbons such as shale gas, means that development may be proposed incrementally within a given area, potentially over substantial periods of time. This is done to access new areas of gas or stimulate the flow of gas in a given location, therefore helping to ensure maximum recovery of the resource and an appropriate return on investment on items such as processing infrastructure. As a result there may be commercial pressure to construct progressively more well pads and/or drill more wells on an existing pad, or re-fracture existing wells.
- 5.134 At this early stage in commercial interest in shale gas in the area, there is considerable uncertainty about the potential scale and distribution of development that could come forward. Indications are that a typical well pad would have a surface area of some 2ha and that the density of well pads per PEDL area would depend on factors including surface constraints and geological factors. It would be influenced by the outcome of further initial exploration activity in the area. Each well pad could be expected to contain several individual well heads, from each of which a number of horizontally drilled wells would be drilled to access the shale gas resource, leading to the possibility of a substantial number of individual wells being drilled per pad. Such

- a scenario has the potential to lead to cumulative impacts as more development is proposed within an area, and to the potential for an incremental increase in impacts on the environment or local communities, including from traffic movements.
- 5.135 If further exploration leads to commercial interest in the production of shale gas in the Plan area, it is vital that a reasonable balance is found between developing the resource and protecting local communities and the environment. This is particularly so bearing in mind that PEDL areas are subject to a range of environmental constraints; are places where people live, work or visit and that they make an important existing contribution to the overall character, economic well-being and perception of the area.
- 5.136 Consequently, it will be very important to ensure that cumulative impacts that could arise through a proliferation of development are assessed and taken into account in considering proposals for hydrocarbon development. Whilst the current state of the evidence does not make it practicable to impose, at this stage in the development of the industry, a specific policy limit on the number of well pads or individual wells that may be acceptable in any particular area, or to specify a minimum separation distance that should be maintained between well pads, the policy sets out a range of criteria which will be used when assessing proposals which could give rise to cumulative impact.
- 5.137 To give an indication at this stage, however, it is considered unlikely that proposals which would lead to a total development density, including operational and restored sites, of more than 10 well pads per 100km² PEDL area (pro-rata for PEDLs of less than 100km²) would be compatible with the purpose of this element of the Policy¹7. For PEDLs located within the Green Belt or where a relatively high concentration of other land use constraints exist, including significant access constraints, a lower density may be appropriate. As PEDL boundaries are based purely on the OS grid and do not reflect other considerations, the location of existing or planned development in adjacent PEDL areas will also be considered in assessing cumulative impact under this Policy.
- 5.138 Where information is available as a result of exploration and/or appraisal activity in a PEDL area, operators should use this when putting forward specific proposals for production to set out, as far as practicable, how those proposals are expected to fit into an overall production scenario for the PEDL area, in terms of any further development that may be anticipated. Such information should refer to development that it is anticipated over the whole of the PEDL area and take account of the entire likely duration of development activity. This can help to ensure that a strategic approach is taken to the development of the area, which includes directing development, as far as practicable, towards the least sensitive locations.
- 5.139 In assessing the potential for cumulative impact, account will be taken of the relationship between the proposed site and the location of other operational hydrocarbons development, the location of sites used for hydrocarbon development which are no longer operational but which have not yet been restored to an agreed condition or afteruse, and the location of other permitted but as yet unimplemented hydrocarbons development. Where a formal Environmental Impact Assessment is required in respect of a specific proposal, the cumulative impacts of that proposal in combination with other development may also be required, depending on the circumstances of the individual case.

<sup>&</sup>lt;sup>17</sup> Where a PEDL straddles the boundary of a National Park or an AONB then this guideline would be applied pro rata to the area of the PEDL falling outside the designated area.

- 5.140 Accommodating any processing facilities and other supporting infrastructure, such as gas treatment, compressor or storage facilities, which may be needed to serve hydrocarbons development may be a challenge, given the predominantly rural nature of the Plan area and the scale and character of the development that could be involved. There are likely to be benefits therefore in locating new hydrocarbon development where it can use existing infrastructure, such as processing and distribution facilities, effectively, thus reducing the need for new development across the Plan area. This could help to reduce overall adverse impacts, including cumulative impacts. Consideration should therefore be given when locating development, and at the design stage, to the potential for the development to use suitable existing infrastructure, including infrastructure developed to serve activities carried out by other operators in adjacent PEDL areas, and developers should seek to deliver this where practicable.
- 5.141 Where new processing or other supporting infrastructure is required, consideration should be given to locating and designing this so that it would have the potential to serve multiple surface sites, potentially including those within the control of other operators. In support of this Policy the mineral planning authorities will encourage and facilitate discussion between PEDL holders or operators where necessary.
- 5.142 Where co-location or sharing is not practicable the priority should be for new facilities to be located on brownfield sites, industrial or employment land or, where the use of agricultural land is necessary, on land of lower agricultural quality in preference to higher quality land<sup>18</sup> where practicable in order to ensure consistency with national policy and guidance.
- 5.143 Whilst oil and gas development has the potential to bring local economic benefits to the area, such as through employment and positive impact on the local service economy, there is also the potential for adverse impact on elements of the existing economy. Tourism and recreation are an important part of the wider economy in Ryedale, Scarborough and Hambleton Districts, in the North York Moors National Park and in the City of York. The quality of the natural environment, the opportunities for outdoor recreation and the cultural and heritage assets in the area all play an important part in attracting visitors. Furthermore, many local businesses in the area, including within the agricultural and manufacturing sectors, benefit from the current perception that they operate in a high-quality rural environment.
- 5.144 In some cases individual sites or locations important to the visitor economy are already designated for protection in law or policy. However, many are not and it will be important to ensure that, in determining proposals for hydrocarbons development in the area, consideration is given to the potential for adverse impact on the existing economy, including provision of appropriate mitigation measures where necessary.
- 5.145 It is acknowledged that some of the adverse impacts of hydrocarbon development can be of relatively short duration, or intermittent in nature. Examples include the need for increased heavy vehicle movements during the installation and removal of drilling equipment, or during phases where any hydraulic fracturing is taking place, and the need for 'workovers' at existing well sites. Where such activity is proposed in locations where there could be a significant impact on the visitor economy, proposals should include consideration of whether the activity could be timed to avoid local school holiday periods.

<sup>&</sup>lt;sup>18</sup> i.e. not on land Grades 1, 2 and 3a within the DEFRA agricultural land classification system

- 5.146 Unlike other forms of minerals development currently taking place or expected in the Plan area, some phases of hydrocarbons development, such as the drilling of a well, require 24-hour operations. Such operations have acute potential to impact on local communities adversely, for example due to noise and light intrusion. This potential exists over much of the area that is currently subject to PEDLs, which is rural in nature, often with relatively low background noise levels, and relatively dark night skies. It is therefore important that locations for development are selected which will ensure adequate separation distances from residential property and other sensitive receptors. This would also help to ensure adequate protection from other potential impacts, such as emissions to air or water. The adequacy of separation distances to properties and other receptors will need to be determined by the Mineral Planning Authority on a case by case basis but in all cases a rigorous assessment of potential impacts is required and a high standard of mitigation provided where necessary. In order to ensure that an appropriately high standard of protection can be maintained, and to help to provide clarity on the approach to be followed by the Mineral Planning Authorities, it is considered that a minimum horizontal separation distance of 500m should be maintained between the proposed development and occupied residential property or other sensitive receptors, unless there are exceptional circumstances. A 500m distance is considered to represent a reasonable distance taking into account the potential for a range of impacts including noise, vibration, light pollution, visual impact and other emissions, as well as the potential for some forms of hydrocarbon development to generate disturbance during night time periods, when there is potential for a greater degree of perceived impact. For the purpose of interpreting this approach, the term 'sensitive receptor' includes residential institutions such as residential care homes, children's homes, social services homes, hospitals and nonresidential institutions such as schools.
- 5.147 In considering appropriate noise limits at sensitive receptors, operators will as a minimum be expected to meet the suggested limits set out in the national Planning Practice Guidance, with the objective of ensuring a high standard of protection for local amenity. Site lighting should be designed and located to ensure minimum light spillage beyond the site boundary.
- 5.148 A further specific consideration associated with hydraulic fracturing is the possibility of induced seismicity. This has the potential to impact local amenity adversely and can be a significant concern to local communities. Although evidence suggests that any earth tremors that could be induced are likely to be of very low magnitude, it will be important to ensure that development which could give rise to induced seismicity is located in areas of suitable geology. Proposals should therefore be supported by information which demonstrates the known location of any faults and an assessment of the potential for induced seismicity to occur as a result of the proposed development. Operators will be expected to apply the DBEIS traffic light system (see Fig.15) during their operations.
- 5.149 The potential for emissions to water or air is also a key issue, particularly for proposals involving hydraulic fracturing. Although these are primarily matters controlled by other regulators (see below), they may have implications for the use and development of land, and local communities may be concerned about the potential for adverse impacts on health, which is also a relevant consideration in planning. Where proposals are put forward for development involving hydraulic fracturing, an air quality monitoring plan should be included. This should set out the measures to be taken to monitor air quality in the vicinity of the site, including the parameters to be monitored (to include parameters which relate to vehicle movements), the locations for monitoring and arrangements for reporting of results. A Health Impact Assessment should also be provided as part of an Environmental Impact Assessment, utilising any relevant data arising from baseline monitoring,

- including air quality monitoring and from other sources. This assessment should identify any likely significant health impacts, any mitigation and also identify proposals for further monitoring.
- 5.150 A range of other impacts associated with hydrocarbon development have the potential to cause impact on local amenity, and further policy on this matter is contained in Policy D02, which will be applied as relevant when considering proposals for all forms of minerals and waste development activity. The requirements of Policy D11 relating to the sustainable design, construction and operation of development will also need to be considered, in order to help ensure that greenhouse gas emissions, water consumption and generation of waste are minimised.
- 5.151 Hydrocarbon development is subject to a range of other regulatory regimes which provide control over certain aspects of the operations. These are administered by organisations such as the Environment Agency, the Health and Safety Executive and the DBEIS. National planning guidance is clear that planning authorities should not seek to duplicate these controls, and should assume that other regulatory regimes will operate effectively. The mineral planning authorities will therefore seek to work effectively with other regulatory bodies to ensure that a robust approach is taken to protect the environment and local amenity, recognising that issues relevant to the use and development of land are matters for the planning system.
- 5.152 If significant environmental impacts are likely the minerals planning authority will require the applicant to undertake an Environmental Impact Assessment (EIA). It is established in law that 'projects' cannot be sub-divided to avoid proper application of the regulations. If EIA is required it is expected that applicants will submit sufficiently detailed information to allow the impact of the whole development to be considered.

# Policy M18: Other specific criteria applying to hydrocarbon development

- 1) Waste management and reinjection wells
  - i) Proposals for hydrocarbon development will be permitted where it can be demonstrated, through submission of a waste water management plan, that arrangements can be made for the management or disposal of any returned water and Naturally Occurring Radioactive Materials arising from the development. Proposals should, where practicable and where a high standard of environmental protection can be demonstrated, provide for on-site management of these wastes through re-use, recycling or treatment. Where off-site management or disposal of waste is required, proposals should demonstrate that adequate arrangements can be made for this. Where new off-site facilities are proposed in the Plan area for the management or disposal of waste arising from hydrocarbons development, these should be located in accordance with the principles identified in Policies W10 and W11.
  - ii) Proposals for development involving re-injection of returned water via an existing borehole, or the drilling and use of a new borehole for this purpose, will only be permitted in locations where a high standard of protection can be provided to ground and surface waters; they would comply with all other relevant requirements of Policy M16 and M17 and where it can be demonstrated that any risk from induced seismicity can be mitigated to an acceptable level.

# 2) Decommissioning and restoration

Proposals for hydrocarbon development will be permitted where, subject to other regulatory requirements, it can be demonstrated that:

- i) Following completion of the operational phase of development, or where wells are to be suspended pending further hydrocarbon development, any wells will be decommissioned so as to prevent the risk of any contamination of ground and surface waters and emissions to air; and
- ii) All plant, machinery and equipment not required to be retained at the site for operational purposes would be removed and the land restored to its original use or other agreed beneficial use within an agreed timescale.
- iii) For unconventional hydrocarbon development, the Mineral Planning Authority may require provision of a financial guarantee, appropriate to the scale, nature and location of the development proposed, in order to ensure that the site is restored and left in a condition suitable for beneficial use following completion of the development.

Main responsibility for implementation of policy: NYCC , NYMNPA, CYC and District and Minerals industry			
Key links to other relevant policies and objectives			
M17, M18, S01, S05, D01, D02, D03, D04, D05, D06, D07,	Objectives 5, 6, 9, 10,		
D08, D09, D10, D11, D12	12		
Monitoring: Monitoring indicator 18 (see Appendix 3)			

## **Policy Justification**

- 5.153 A significant issue with hydrocarbon development, particularly development involving hydraulic fracturing, is the need to manage the various forms of waste water that may be returned to the surface via a borehole. This can include water originally held within the rock (known as formation water) and, where hydraulic fracturing is involved, a proportion of the fracture fluid which returns to the surface via the borehole, known as flowback fluid. At production stage produced water arising as condensate in the gas can also occur. Such waste can arise in substantial volumes and may contain Naturally Occurring Radioactive Materials (NORM) and other contaminants. It may be practicable to prepare waste water on site for re-use, through cleaning it, or subject it to other reprocessing so that it can be recycled. Relevant processes can include filtration, disinfection, oxidation, sterilisation, sedimentation and electrocoagulation. It may also be practicable to treat some waste at the site prior to any requirement for off-site disposal.
- 5.154 Provided a high standard of environmental protection is maintained to prevent spillage that could result in contamination of surface or groundwater, on-site preparation for re-use, recycling or treatment is likely to represent the most sustainable option, minimising the need to transport waste and promoting increased re-use or recycling in line with waste policy objectives in the Joint Plan. Where this is not practicable or appropriate, then off-site treatment or disposal will be required. The need for appropriate management of waste water is an important consideration for these forms of development, given the potentially large volumes that could arise. Proposals which would generate waste water should therefore be supported by a waste water management plan, identifying the measures proposed, including any off-site arrangements, to ensure the safe and sustainable management and transport of the waste in order to minimise risks to local communities or the environment. Further information on the protection of ground and surface waters, including the

- requirements of the Water Framework Directive, is provided in Chapter 9 in the section on the Water Environment.
- 5.155 Evidence suggests that there are a small number of existing facilities in and around the Yorkshire and Humber area which may be able to receive such waste, and these are likely to represent the nearest appropriate installations for management of this form of waste. However, it is possible that if hydraulic fracturing activity develops on a significant scale, either inside or outside the Plan area, there will be a need for further development of suitable waste management infrastructure. At this stage it is not practicable to assess in any detail the likely scale or location of the capacity that could be required. However, the existing waste policies in Chapter 6 of the Joint Plan, particularly relevant elements of Policies W10 and W11, provide a basis for considering any applications for the development of local capacity if required.
- 5.156 Reinjection of water down existing wells, or new wells drilled specifically for this purpose, is sometimes proposed as a disposal method and is most likely to be appropriate for water which does not contain returned flowback fluid, given that such fluid poses a pollution risk. Whilst the Environment Agency has indicated that reinjection of flowback fluid is not necessarily prohibited, it currently takes the view that a precautionary approach should be applied and that this method of disposal does not represent the Best Available Technique. This part of Policy M18 will therefore need to be implemented taking into account the position of other relevant regulators, particularly the Environment Agency, at the time any planning application is being considered. Whilst in some circumstances reinjection of water may be an appropriate means of helping to manage waste without the need for off-site transport, it will be particularly important to ensure that it would only take place where a high standard of protection can be provided to ground and surface water resources. A specific issue sometimes associated with this form of development is the potential for re-injected water to act as a trigger for the activation of geological fault movements, potentially leading to very small scale induced seismic activity. Proposals for this form of development should therefore be supported with detailed information on the underlying geology of the site and an assessment of the potential for induced seismicity, together with any proposed mitigation.
- 5.157 Hydrocarbon development can be of relatively short duration (i.e. several weeks or months) or, in the case of production of an oil or gas field, can last up to some 20 years. Whatever the duration of the development, it is important to ensure that applicants provide an appropriate level of detail, at the outset, on how it is intended to decommission and restore the site to a beneficial afteruse. This should include information about the dismantling of equipment and clearance of the site, the decommissioning of any wells to prevent the risk of contamination of ground or surface waters or any emissions to air; and how the site will be restored to an appropriate after use when operations cease, in accordance with relevant elements of Policy D10 'Reclamation and Afteruse', within a specified timescale. Other regulators also play a role in ensuring that decommissioned sites would not pose a risk as a result of pollution of ground or surface waters or emissions to air.
- 5.158 Unlike development of conventional gas resources, or indeed a range of other forms of minerals development, which are well-established industries, development involving hydraulic fracturing for shale gas, or development for some other forms of unconventional gas, would involve new and relatively unfamiliar processes in the Plan area and in the UK generally. As a result there is no well-established track record of the successful progression of development from the operational stage through to the final decommissioning and restoration of the site. The national Planning Practice Guidance states that a financial guarantee provided by the

- operator to cover restoration and aftercare costs can be justified where a novel approach or technique is to be used.
- 5.159 At the time of preparing this Joint Plan, unconventional hydrocarbon development, particularly for shale gas and other technologies such as Underground Coal Gasification, is unproven on a commercial scale in the UK. The relevant mineral planning authority may therefore, depending on the scale and nature of the development proposed and sensitivity of the location, require provision of an adequate financial guarantee. This is to ensure that there is appropriate financial provision in place, at the outset, to safeguard the satisfactory restoration and aftercare of the land in accordance with planning requirements. Whether this policy should be continued throughout the plan period will be considered at the first review of the Joint Plan.

# **Carbon and Gas Storage**

# Policy M19: Carbon and gas storage

Proposals for carbon capture and storage and the underground storage of gas will be permitted where it has been demonstrated that:

- i) The local geological circumstances are suitable;
- ii) The proposals would not have an unacceptable impact on the quality and availability of ground and surface water resources, on land stability, or on public health and safety;
- iii) There would be no unacceptable impact on the environment or local communities: and
- iv) The proposals are consistent with other relevant policies in the Plan.

Transport of carbon or gas should be via pipeline with the routing of lines selected to give rise to the least environmental or amenity impact.

**Main responsibility for implementation of policy:** NYCC , CYC, NYMNPA and Minerals industry

KΔV	ı linke tı	n other i	rolovant	noliciae	and objectives	
L/C/	/ แแกว แ	J UHIEL I	CICVAIIL	ひひけいにつ	ally objectives	

D01, D02, D03, D04, D05, D06, D07, D08, D09, D10, D11,	Objectives 9, 10, 11, 12
D12	

**Monitoring:** Monitoring indicator 19 (see Appendix 3)

#### **Policy Justification**

5.160 Carbon Capture and Storage is a technique which can be used to reduce carbon dioxide emissions into the atmosphere from sources such as fossil fuel power stations and Underground Coal Gasification. It involves capturing carbon dioxide, either before or after burning it, transporting it in pipelines and permanently storing it deep underground in suitable geological formations. The Government believes Carbon Capture and Storage has potential to be an important technology in climate change mitigation. Potentially suitable geologies have been identified across the UK including areas within Ryedale and Scarborough which may be suitable for such processes. Proposals have been under consideration (via the National Significant Infrastructure Planning procedures) for the capture and storage of carbon from Drax power station, in North Yorkshire, although the cancellation of the project was recently announced. Whilst the proposals would have involved construction of a carbon transport pipeline across part of the Plan area, carbon storage would have taken place within depleted gas fields under the North Sea. In the current circumstances, it is not expected that proposals for storage within the Plan area are likely within the Plan period. However, national policy requires minerals planning

# **Chapter 9: Development Management**

9.1 The following sections deal with a range of issues relevant to consideration of planning applications for minerals or waste development in the Plan area.

# Presumption in favour of sustainable minerals and waste development

9.2 At the heart of the National Planning Policy Framework is the principle of sustainable development, which should be seen as a golden thread running through both plan making and decision-making. This forms the basis of the Government's 'model policy' on the presumption in favour of sustainable development.

# Policy D01: Presumption in favour of sustainable minerals and waste development

When considering development proposals the Authorities will take a positive approach that reflects the presumption in favour of sustainable development contained in the NPPF. The Authorities will always work proactively with applicants to find solutions which mean that proposals can be approved wherever possible, and to secure development that improves the economic, social and environmental conditions in the area.

Planning applications that accord with the policies in this Local Plan (and, where relevant, with policies in neighbourhood plans) will be approved without delay, unless material considerations indicate otherwise.

Where there are no policies relevant to the application or relevant policies are out of date then the Authority will grant permission unless:

- Any adverse impacts of granting permission would significantly and demonstrably outweigh the benefits, when assessed against the policies in the NPPF taken as a whole; or
- Specific policies in the NPPF indicate that development should be restricted such as policies relating to National Parks and AONBs. Where proposals constitute major development in the National Park and AONBs they will be assessed against the requirements for major development in designated areas set out in Policy D04 of this Joint Plan.

Main responsibility for implementation of policy: NYCC, CYC and NYMNPA and Minerals and Waste industry

Key links to other relevant policies and objectives

D02, D04 Objectives 1, 2, 4, 5, 6, 7, 8, 9, 10, 11, 12

Monitoring: Monitoring indicator 45 (see Appendix 3)

### **Policy Justification**

9.3 Paragraph 14 of the NPPF states that the presumption in favour of sustainable development does not apply where specific policies in the NPPF indicate that development should be restricted. A footnote indicates that this includes National Parks and AONBs, as well as certain other designations<sup>43</sup>. The fact that around a

<sup>&</sup>lt;sup>43</sup> These include sites protected under the Birds and Habitats Directives, Sites of Special Scientific Interest, Green Belt, Local Green Space, Heritage Coast

- third of the Plan area is within either the North York Moors National Park or one of the AONBs makes it appropriate to refer to these specifically in the Policy.
- 9.4 In the National Park and AONBs, proposals for 'major development' (which is not defined in legislation or guidance) should be refused except in exceptional circumstances and where it can be demonstrated they are in the public interest. Within these parts of the Plan area, the presumption in favour of sustainable development will need to be applied in the context of this clear policy. As there is potential for minerals and waste development to constitute major development, it is considered appropriate to refer to this in the Policy.

# **Development Management Criteria**

- 9.5 Planning law requires that planning applications be determined in accordance with the development plan unless material considerations indicate otherwise. The NPPF states that local plans should contain development management policies for minerals development.
- 9.6 There are a range of matters which need to be considered in determining planning applications for minerals and waste developments, in addition to the specific considerations relating to particular types of minerals and waste development and related infrastructure addressed in the preceding Chapters. These include matters such as the protection of the environment and local communities and, where applicable, reclamation and aftercare requirements.
- 9.7 The NPPF requires minerals plans to 'set out environmental criteria to ensure that minerals operations do not have unacceptable impacts on the natural and historic environment or human health including from noise, dust, visual intrusion, traffic, tip and quarry slope stability, differential settlement of quarry backfill, mining subsidence, increased flood risk, impacts on the flow and quantity of surface and groundwater and migration of contamination from the site; and take into account the cumulative effects of multiple impacts from individual sites and/or a number of sites in a locality'. National Waste Planning Policy requires planning authorities to give consideration to a range of effects including on water resources, land stability, visual intrusion, nature conservation, the historic environment, traffic and access, air emissions, dust, odour, vermin and birds, noise and vibration and litter.
- 9.8 The following sections present a range of development management policies for minerals and waste development. These policies operate alongside any other policies in the Joint Plan that are contained in the preceding Chapters.

# **Local Amenity Issues**

9.9 Although essential forms of activity, minerals and waste developments can, as a result of the nature and sometimes scale of activity, have the potential to cause adverse impacts on the amenity of local communities (including residents, visitors and local businesses operating in those communities). A key role for the Joint Plan is to help ensure that, where development does need to take place, it can be managed and controlled to ensure that unacceptable impacts on amenity do not arise.

# Policy D02: Local amenity and cumulative impacts

1) Proposals for minerals and waste development, including ancillary development and minerals and waste transport infrastructure, will be permitted where it can be demonstrated that there will be no unacceptable impacts on local amenity, local

location and the extent to which it has more than a local impact. It should be noted that major development in terms of paragraph 116 of the NPPF is not the same as that defined under the Town and Country Planning Act (Development Management Procedure Order) (England) Order 2010. For this reason, Policy D04 seeks to give further local guidance on the approach to be taken to this issue.

- 9.25 For major development in the National Park and AONBs, the four strands of the major development test need to be addressed in order to determine whether the proposal represents an exceptional circumstance and is in the 'public interest'. One of the main considerations in this assessment, where relating to proposals for minerals extraction, should be the need for the resource itself, including at a national level, and whether there are alternative sources available to meet any national need. The outcome of these considerations will then, where relevant, need to be assessed in accordance with the Habitats Regulations and other relevant policies contained in this Joint Plan and the NPPF. Applicants will be expected to supply sufficient information to demonstrate robustly that proposals fulfil the requirements of the major development test.
- 9.26 Section 11A(2) of the National Parks and Access to the Countryside Act 1949, Section 17A of the Norfolk and Suffolk Broads Act 1988 and Section 85 of the Countryside and Rights of Way Act 2000 require that 'in exercising or performing any functions in relation to, or so as to affect, land' in National Parks and Areas of Outstanding Natural Beauty, relevant authorities 'shall have regard' to their purposes. The duty applies to all public bodies, not just National Park Authorities. Planning guidance states that this duty is relevant when considering development proposals situated outside National Parks or Area of Outstanding Natural Beauty boundaries, but which might have an impact on and implementation of, the statutory purposes of these protected areas.
- 9.27 When considering the setting of National Parks and AONBs the issue is not whether the proposal will be seen but whether its scale, nature and location will detract from the special qualities of the area. One of the purposes of National Park designation is to promote opportunities for the understanding and enjoyment of the special qualities of the Park by the public. This purpose can be significantly eroded by development located outside the National Park boundary, especially where the development would be prominent in the context of the views into and out of the Park, particularly from important public rights of way, or where it would harm tranquillity and impact on the dark night skies. Applicants will be expected to demonstrate that proposals will not harm the special qualities of the AONBs and the North York Moors National Park. Although the Yorkshire Dales National Park is producing its own development plan for minerals and waste, consideration also needs to be given to the potential for any impact on the setting of this National Park as a result of proposals in the Plan area.

#### **Green Belt**

9.28 The Government attaches great importance to Green Belts. The NPPF advises that when considering planning applications for development in such areas, substantial weight should be given to any harm to the Green Belt.

# Policy D05: Minerals and waste development in the Green Belt

Part 1) - Minerals

Proposals for minerals development within the York and West Yorkshire Green Belts will be supported where it would preserve the openness of the Green Belt and, where the development would be located within the York Green Belt, would preserve the historic character and setting of York. Where minerals extraction in the Green Belt is

permitted, reclamation and afteruse will be required to be compatible with Green Belt objectives.

## Part 2) - Waste

Proposals for waste development in the Green Belt, including new buildings or other forms of development which would result in an adverse impact on the openness of the Green Belt or on the purposes of including land within the Green Belt, including those elements which contribute to the historic character and setting of York, will be considered inappropriate.

Substantial weight will be given to any harm to the Green Belt and inappropriate waste development in the Green Belt will only be permitted in very special circumstances, which must be demonstrated by the applicant, in which the harm by reason of inappropriateness, or any other harm, is clearly outweighed by other considerations.

The following forms of waste development will be appropriate in the Green Belt provided they preserve the openness of the Green Belt and do not conflict with the purposes of including land in the Green Belt, including those elements which contribute to the historic character and setting of York:

- i) open windrow composting;
- ii) individual farm-scale on-farm composting and anaerobic digestion;
- iii) recycling of construction and demolition waste in order to produce recycled aggregate where it would take place in an active quarry or minerals transport site and is linked to the life of the quarry or site;
- iv) short term waste sorting and recycling activity in association with, and on the same site as, other permitted demolition and construction activity;
- v) recycling, transfer and treatment activities at established industrial and employment sites in the Green Belt where the waste development would be consistent with the scale and nature of other activities already taking place at the site:
- vi) landfill of quarry voids including for the purposes of quarry reclamation and where the site would be restored to an after use compatible with the purposes of Green Belt designation;
- vii) small scale deposit of inert waste for agricultural improvement purposes or the improvement of derelict or degraded land; and
- viii) continued activities within the footprint of established waste sites in the Green Belt.

Main responsibility for implementation of policy: NYCC and CYC and Minerals and Waste industry

Key links to other relevant policies and objectives

101 M16, M17, W03, W04, D10

Monitoring: Monitoring indicator 49 (see Appendix 3)

#### **Policy Justification**

9.29 There are significant areas of Green Belt in the Plan area, including parts of the West Yorkshire Green Belt (affecting parts of Selby District and Harrogate Borough) and the York Green Belt (affecting parts of Ryedale, Hambleton and Selby Districts as well as the City of York area). A detailed inner Green Belt boundary for York is yet to be defined, along with parts of the outer boundary. The City of York Green Belt is different to the West Yorkshire Green Belt in that it is one of only six Green Belts in England whose primary purpose is to safeguard the character and setting of a historic city. Although the York Green Belt performs some of the other Green Belt functions to some extent, these are not as important as its primary purpose.

- 9.30 Minerals extraction can only take place where suitable resources occur and there is significant overlap between the distribution of some resources (such as Magnesian Limestone) and the Green Belt. There are a number of long established quarries in the Green Belt in Selby District. National policy states that minerals extraction in the Green Belt is not inappropriate provided the openness of the Green Belt is preserved and where it would not conflict with the purposes of including land in the Green Belt. The purposes of the Green Belt as defined in national policy include:
  - to check the unrestricted sprawl of large built up areas;
  - · to prevent neighbouring towns merging into one another;
  - to assist in safeguarding the countryside from encroachment;
  - to preserve the setting and special character of historic towns; and
  - to assist in urban regeneration, by encouraging the recycling of derelict and other urban land
- 9.31 It is likely that in many cases suitably designed, landscaped and restored minerals workings can be accommodated in the Green Belt. Where proposals for extraction in the Green Belt are made, applicants should ensure that careful consideration has been given to the potential impact of the development on the openness of the Green Belt and the purposes of the relevant Green Belt designation, including the impact from any associated plant and infrastructure. Particular consideration should be given to the impact of proposals for the exploration, appraisal and development of hydrocarbons, including unconventional gas resources in the Green Belt, owing to the particular characteristics of, and potential impacts associated with, this form of development. These can include the need for tall structures associated with drilling and related appraisal activity and, potentially, the need for multiple well pads to access the resource. In all cases appropriate design and mitigation measures should be incorporated, where necessary and it will also be necessary to ensure that any proposed reclamation and afteruse is compatible with Green Belt objectives.
- 9.32 In this regard, it should be noted that mineral workings subject to a restoration condition are specifically excluded from the definition of Previously Developed Land in the NPPF (Annex 2) and therefore do not benefit from any additional flexibility afforded to previously developed land in the Green Belt, in terms of any further uses that may be acceptable. The primary aim of the restoration and aftercare of sites in the Green Belt should be to ensure that the site remains in an undeveloped state and returned to the condition and use that existed prior to minerals development or other use compatible with Green Belt objectives.
- 9.33 Waste management activities are generally not constrained by geology in the same way as minerals extraction and there is therefore more locational flexibility. However, other national policy has a bearing on the choice of locations for waste management, including the need to promote community responsibility in the management of waste and to reduce travel. As a result there can be benefits in ensuring that waste facilities are well-located in relation to main sources of arisings, which tend to be in the more urbanised parts of the Plan area, to help to reduce the need for transport. There can also be benefits in using established infrastructure effectively. As Green Belt is designated in association with larger urban areas there can be some conflict between identifying suitable locations for waste facilities, and protection of the Green Belt.
- 9.34 National waste planning policy indicates that planning authorities should first look for suitable sites and areas outside the Green Belt for waste management facilities that, if located in the Green Belt, would be inappropriate development and local planning authorities should recognise the particular locational needs of some types of waste management facilities when preparing their Local Plan. This suggests that some

- forms of waste development might be permissible in the Green Belt, in the circumstances of a particular case.
- 9.35 In order to provide local guidance on this matter, the policy identifies a number of types of waste management activities and types of locations where waste development may be appropriate, provided that openness is maintained and the development would be consistent with the purposes for which the land is included in the Green Belt.
- 9.36 The Harewood Whin (WJP11) site in the City of York is a well-established waste facility in the general extent of York's Green Belt, where a range of waste management activities are taking place. The site plays an important strategic role in the management of waste arising in York and North Yorkshire and is located in close proximity to York as the largest urban centre in the Plan area. It is considered that further development within the footprint of existing sites such as this could be appropriate in principle provided that any existing impact on openness, or extent of conflict with the purposes of Green Belt designation associated with the site would not be significantly increased.
- 9.37 The North Selby Mine (WJP02) site is also allocated within the general extent of York's Green Belt. This site holds an unimplemented permission for a substantial anaerobic digestion facility, which was approved as it was considered compatible with the site's continued location within the Green Belt.
- 9.38 Duttons Farm (WJP05) is also allocated within the Green Belt as a site for waste disposal to support the restoration of the site following the extraction of engineering clay. A number of other established waste management sites are also located in the West Yorkshire Green Belt within Selby District.
- 9.39 As with minerals development, where proposals for waste development in the Green Belt are made, applicants should ensure that careful consideration has been given to the design of the development and that mitigation measures are incorporated where necessary.

# Landscape

9.40 The Plan area has a rich and varied landscape ranging from moorland to rolling farmland to low-lying areas, and seascapes characterised by high cliffs. Landscape is defined by the European Landscape Convention as 'An area as perceived by people, whose character is the result of the action and interaction of natural and/or human factors'.

# Policy D06: Landscape

- 1) All landscapes will be protected from the harmful effects of development.

  Proposals will be permitted where it can be demonstrated that there will be no unacceptable impact on the quality and/or character of the landscape, having taken into account any proposed mitigation measures.
- 2) For proposals which may impact on nationally designated areas including the National Park, AONBs, and the adjacent Yorkshire Dales National Park, a very high level of protection to landscape will be required. Development which would have an unacceptable landscape impact on these areas will not be permitted.
- 3) Protection will also be afforded to the historic character and setting of York and to areas defined as Heritage Coast. Permission will only be granted where it would not lead to an unacceptable impact on the historic character or setting of

York or on the undeveloped character of Heritage Coast, unless the need for, or benefits of, the development outweigh the harm caused.

4) Where proposals may have an adverse impact on landscape, tranquillity or dark night skies, schemes should provide for a high standard of design and mitigation, having regard to landscape character, the wider landscape context and setting of the site and any visual impact, as well as for the delivery of landscape enhancement where practicable.

**Main responsibility for implementation of policy**: NYCC, NYMNPA, CYC, Minerals and Waste Industry and Natural England

Key links to other relevant policies and objectives

Strategic policies in Chapters 5, 6, and 7

Objectives 9, 12

Monitoring: Monitoring indicator 50 (see Appendix 3)

# **Policy Justification**

- 9.41 The variety of landscapes in the area adds much to its overall distinctiveness. A large part of the area is designated or defined nationally (as either National Park or AONB or Heritage Coast) for the quality of its landscape, and some District and Borough Councils have identified local areas of landscape value in their own local plans. A range of other designations are of relevance to landscape considerations. including heritage land which is conditionally exempt from inheritance tax because of its national significance<sup>44</sup>. Unlike National Parks and AONBs, Heritage Coast is not classed as a nationally designated landscape. Its definition is non-statutory, and can only be made with the agreement of local authorities and landowners, and agreed by Natural England. The North Yorkshire and Cleveland Heritage Coast falls mainly within the Plan area, with approximately 70% of the defined area falling within the North York Moors National Park. However, the southern and northern parts do not benefit from protection via National Park designation. A small part of the Flamborough Head Heritage Coast also falls within the Plan area. The NPPF (para 114) requires local planning authorities to 'maintain the character of the undeveloped coast, protecting and enhancing its distinctive landscapes, particularly in areas defined as Heritage Coast, and improve public access and enjoyment of the coast'. Such areas are therefore afforded a relatively high level of significance in national policy terms. Maintaining the setting of the historic City of York is also an important landscape consideration as it is not the subject of specific statutory protection yet is a distinctive and important part of the Plan area. The Vale of York has a flat and low lying landscape with historic views of York Minster tower, Terry's clock tower and other landmark structures<sup>45</sup> and this setting within the landscape forms an intrinsic part of the city's historical significance. In considering impact on landscape setting, regard will be had to factors including the scale and character of the development proposed, any inter-visibility between the development site and the protected asset and the duration of the proposed development.
- 9.42 Although areas afforded specific protection through designations are of particular significance, all landscapes are important in their own right. Due to their nature and sometimes scale, minerals and waste developments can have significant impacts on the landscape. It is therefore important that, in bringing forward proposals, applicants give careful consideration to potential landscape impacts.

<sup>&</sup>lt;sup>44</sup> These areas are not identified under planning legislation but may be material considerations relevant to planning. A number of such areas have been designated in the Plan area. They largely coincide with areas already designated as National Park and AONB, where a high level of policy protection already exists. However some are found elsewhere in the Plan area. Areas currently so designated can be viewed at <a href="https://www.gov.uk/tax-relief-for-national-heritage-assets">https://www.gov.uk/tax-relief-for-national-heritage-assets</a>.

<sup>&</sup>lt;sup>45</sup> Further information can be found in the City of York Council Heritage Topic Paper update 2013

- 9.43 There are a number of Landscape Character Assessments (LCAs) covering the Plan area, including those produced by District and Borough councils, which provide a useful source of information relating to the various landscapes in the area. In addition to the LCAs, a Historic Seascape Characterisation for the Scarborough to Hartlepool coastline is currently being undertaken by Historic England and a North Yorkshire and Lower Tees Valley Historic Landscape Characterisation programme has been produced. Within the National Park and AONBs relevant information may also be available in their respective Management Plans. Applicants should use any available local landscape studies and other relevant information to assist in identifying any potential landscape impacts and mitigation.
- 9.44 In particular, such studies can assist in gaining a wider understanding of the significance of a location or settlement in landscape terms, and how a development proposal may impact not just on the immediate site but on any wider area it may influence. Careful consideration should therefore be given to the wider landscape setting and context of the site, both designated and undesignated, when designing schemes (including any mitigation). In some cases there may be opportunities to enhance local landscape character and quality, for example through landscape planting both on and offsite and as part of minerals site reclamation and applicants should look for opportunities to provide these as part of any proposals.
- 9.45 A study commissioned by NYCC with funding from Historic England in 2010 suggested that landscape provides an important context within which other important assets are found, particularly those relating to biodiversity and the historic environment. It is therefore important to ensure that proposals are informed by a good understanding of any such interactions, as this can lead to a more integrated approach when considering overall impacts and opportunities. The report also highlights the need for effective mitigation and management of any landscape impacts, and the need to ensure that connections between landscape and the natural and historic environment are considered and reflected in the design and implementation of proposals. For major schemes this is likely to require detailed preapplication research and discussion with relevant organisations. More information on the study can be found in the summary report <a href="http://www.northyorks.gov.uk/article/26667/Local-core-documents---managing-landscape-change-project-April-2012">http://www.northyorks.gov.uk/article/26667/Local-core-documents---managing-landscape-change-project-April-2012</a>.
- 9.46 An important aspect of the environment of the Plan area, of relevance when considering landscape impact, is the concept of tranquillity. Tranquillity mapping undertaken for CPRE in 2007 indicated that North Yorkshire was the 7<sup>th</sup> most tranquil of 117 County and Unitary authority areas, with a high degree of tranquillity particularly in the National Parks and AONBs and other less developed parts of the Plan area. A more recent survey by CPRE indicated that 72% of respondents identified tranquillity as the characteristic they valued most about the countryside, and protection of tranquil areas is an objective of the Management Plan for the NYMNP. Although tranquillity cannot be measured in any definitive way, the potential for a development proposal to impact adversely on tranquillity will be a matter to be taken into account when considering applications, particularly those located within or in close proximity to the National Park and AONBs.
- 9.47 A further consideration related to landscape, and which could potentially be impacted by minerals or waste development, particularly in the more rural areas, is the maintenance of dark night skies. The relatively undeveloped nature of large parts of the Plan area, particularly within the National Park and AONBs, mean that there are substantial areas with low levels of light pollution, leading to high-quality starscapes at night which are increasingly rare in England. Proposals for minerals or waste

- development, particularly those with a requirement for significant amounts of external lighting and which are situated in rural locations should ensure that the impact of development on dark night skies is considered and that mitigation in the form of carefully designed and controlled site lighting is provided where necessary.
- 9.48 In those parts of the Plan area designated as National Park or AONBs, any proposals for major development will also need to satisfy the major development test. Effects on the landscape are a specific consideration under the test.

# **Biodiversity and geodiversity**

9.49 The NPPF requires protection and enhancement of biodiversity by 'minimising impacts and providing net gains where possible, contributing to the Government's commitment to halt the overall decline in biodiversity, including by establishing coherent ecological networks that are more resilient to current and future pressures'. The NPPF also requires planning authorities to set criteria-based policies against which proposals for any development on or affecting protected wildlife sites will be judged. Plans should also be positive for the creation, protection, enhancement and management of networks of biodiversity and green infrastructure at a landscape scale. Protection of geodiversity is also an objective of national planning policy.

# **Policy D07: Biodiversity and geodiversity**


- 1) Proposals will be permitted where it can be demonstrated that there will be no unacceptable impacts on biodiversity or geodiversity, including on statutory and non-statutory designated or protected sites and features, Sites of Importance for Nature Conservation, Sites of Local Interest and Local Nature Reserves, local priority habitats, habitat networks and species, having taken into account any proposed mitigation measures.
- 2) A very high level of protection will be afforded to sites designated at an international level, including SPAs, SACs and RAMSAR sites. Development which would have an unacceptable impact on these sites will not be permitted.
- 3) Development which would have an unacceptable impact on the notified special interest features of a SSSI or a broader impact on the national network of SSSIs, or the loss or deterioration of ancient woodland or aged or veteran trees, will only be permitted where the benefits of the development would clearly outweigh the impact or loss.
- 4) Where development would be located within an Impact Risk Zone defined by Natural England for a SPA, SAC, RAMSAR site or SSSI, and the development is of a type identified by Natural England as one which could potentially have an adverse impact on the designated site, proposals should be accompanied by a detailed assessment of the potential impacts and include proposals for mitigation where relevant.
- 5) Through the design of schemes, including any proposed mitigation measures, proposals should seek to contribute positively towards the delivery of agreed biodiversity and/or geodiversity objectives, including those set out in agreed local Biodiversity or Geodiversity Action Plans, or in line with agreed priorities of any relevant Local Nature Partnership, with the aim of achieving net gains for biodiversity or geodiversity and supporting the development of resilient ecological networks.
- 6) In exceptional circumstances, and where the development site giving rise to the







# Minerals and Waste Joint Plan



# Addendum of Proposed Changes to Publication Draft

**July 2017** 

# Introduction

- 1. As planning authorities for minerals and waste in each of their areas, North Yorkshire County Council, City of York Council and the North York Moors National Park Authority have a responsibility to take decisions on planning applications for related development. The three Authorities, (referred to as 'the Authorities'), also have a duty to produce planning policies to help to take those decisions.
- 2. The Authorities have worked jointly to prepare a Minerals and Waste Joint Plan, referred to as the 'Joint Plan', containing planning policies to help us to take decisions about matters such as where, when and how minerals and waste developments should be planned and controlled up to 31 December 2030.
- 3. Work commenced on the Joint Plan in May 2013, with further rounds of consultation taking place through an Issues and Options consultation in February 2014, followed by a Supplementary Sites consultation in January 2015 and a Preferred Options consultation in November 2015. After considering all the responses received at all stages, together with other available evidence, the Publication Draft Plan and Policies Map were published, in accordance with regulation 19 of the Town and Country Planning (Local Planning) (England) Regulations 2012, to provide an opportunity for representations to be made regarding legal compliance and the 'soundness' of the Joint Plan, before it is submitted for examination in public by an independent planning inspector.
- 4. The Joint Plan was made available for a period of representations for six weeks from 9<sup>th</sup> November to 21<sup>st</sup> December 2016. Representations received at this stage have been assessed and as a result a number of amendments to the Plan are being proposed.
- 5. This **Addendum of Proposed Changes** is being provided as an opportunity to consider, and make comments on the proposed amendments before the Publication Draft Plan is submitted, along with the other submission documents including the Addendum, for examination in public.
- 6. The Addendum clearly indicates the proposed change and the corresponding part of the Publication Draft Plan that would be amended The Publication Draft Plan and supporting documents are available to view at <a href="www.northyorks.gov.uk/mwjointplan">www.northyorks.gov.uk/mwjointplan</a>. The Addendum of Proposed Changes, and any submitted representations, will be reviewed by the planning inspector during the examination in public.
- 7. Representations can be made over an eight week period on matters of soundness and legal compliance with relevant legislation.

# **Explanation of the Proposed Changes**

- 8. This **Addendum of Proposed Changes** is being provided as an opportunity to consider, and make comments on the proposed amendments before the Publication Draft Plan is submitted, along with the other submission documents including the Addendum, for examination in public.
- 9. The Addendum clearly indicates the proposed change and the corresponding part of the Publication Draft Plan that would be amended. The Addendum of Proposed Changes, and any submitted representations, will be reviewed by the planning inspector during the examination in public.

- 10. It is recognised that many of the proposed changes are technical in nature and it may not be immediately obvious what this change means in terms of applying the policies to planning applications in the future.
- 11. A brief summary and explanation of the proposed changes on a topic basis is provided below to assist you. The acronym PC and a numbered suffix refers to a specific proposed change as set out in Parts A and B of this Addendum.

#### General

12. The proposed changes do not alter the overall policy approach in the Plan. The majority of the amendments are to reflect factual and typographical changes and to add clarity to policies which have been highlighted through representations received at Publication stage and by officers.

# Minerals (PC50-PC53)

- 13. The change to Policy M06 Landbanks for Crushed Rock provides clarity on the time period that the policy applies over for the separate landbank for Magnesian Limestone. This will be throughout the plan period. The change to the supporting text corrects a factual error.
- 14. The changes to the supporting text in relation to silica sand clarifies the current situation in the other two minerals planning authorities in England with reserves for silica sand and provides an update on the realignment of the A59.

#### Hydrocarbons (oil and gas) (PC03-PC06, PC54-PC81)

15. As the majority of the representations received were in relation to the hydrocarbon section of the Plan, the number of changes proposed to this section is quite extensive. The changes initiated by the LPAs in Part A of the Addendum of Proposed Changes are just to correct typological errors. The proposed changes in Part B in response to representations are more significant. The proposed changes to the background section relate to the process, regulatory regime and definitions related to hydrocarbons.

# **Background text**

- 16. On the whole, these are to clarify what the processes are, for example by changing 'drilling' to 'activity' clarifies that it is aspects of unconventional gas development other than drilling which may mean that development activity takes place over longer periods of time. In addition, the changes provide clarity as to the expected nature of development such as level of activity at different stages of development, the fact that the production stage of development may involve the re-fracturing of existing wells.
- 17. The changes in relation to the regulatory regime text are to clarify what the specific roles are for the Minerals Planning Authorities, Environment Agency, Health and Safety Executive, Department for Business, Energy and Industrial Strategy (formerly DECC) so it is clear who has responsibility for the different aspects of hydrocarbon development.
- 18. Changes to the definitions section reflect more accurately the distinctions between the development activity associated with conventional and unconventional hydrocarbon resources. Further definitions are provided in the glossary. Conventional hydrocarbons are oil and gas where the reservoir is in porous rock such as sandstone or limestone and can be extracted using traditional drilling techniques. Unconventional hydrocarbons refer to the type of oil and gas that cannot be extracted using traditional drilling techniques and include underground coal gasification, coal bed and coal mine methane and shale gas.

#### Policy M16

19. The changes to the supporting text to Policy M16 reflect the latest Government position

- (the original text referred to a consultation document which has now been introduced as policy). The implications of this change will mean that additional restrictions will be applied to operations using more than 1,000 cubic metres of fluid.
- 20. Text has been added which highlights that the minerals planning authorities are not seeking to unreasonably restrict activity typically associated with the production of conventional resources. In practice this will mean that well-established industries will not suddenly be subject to much tighter restrictions.

#### Policy M17

- 21. The proposed change to Policy M17 which seeks to replace 'planned' with 'permitted' in the context of the status of well pads that the policy applies to. 'Planned' could be interpreted in different ways and leaves the policy open to uncertainty whereas 'permitted' clearly means those well pads with planning permission (either implemented or not).
- 22. A proposed change has been made which recognises the potential impacts on air quality as a result of increased vehicle movements in relation to hydrocarbon development.
- 23. The remaining changes to the supporting text of M17 more accurately reflect the direction of national policy, guidance and available evidence.

#### Policy M18

- 24. The proposed change to policy M18 which removes the need to decommission wells that are to be suspended pending further hydrocarbon development is in line with the relevant regulatory requirements which state that wells which have reached the end of their operational phase should be decommissioned.
- 25. The change to the text in reference to water returned to the surface via a borehole has been amended to reflect that water arising on site may not always constitute waste. In practice this will mean that operators will need to have in place methods of testing the content of water arising on site and methods for dealing with genuine waste water as well as other water arising on site.

#### Potash and salt supply (PC07 - PC11, PC82)

26. Changes have been made to policy headings to relate to potash (in its general form) and rock salt rather than referencing polyhalite as there are other forms of potash. Amendments have then been made to the supporting text to define these different forms of potash which is considered necessary as there are different policy requirements depending on the form of potash and the national need for the mineral. Also each form of potash requires different levels of infrastructure requirements and as such it is important to make these distinctions.

#### Waste (PC12-PC14, PC83)

27. The proposed change to policy W11 1) recognises that it will be acceptable in principle to site new waste management facilities next to existing waste management sites where it can be demonstrated that co-locational benefits would arise. This is in line with the direction of policy W10 which sets out the overall locational principles for the provision of waste capacity.

# **Transport and Infrastructure (PC15-PC16, PC86-PC88)**

28. The proposed change to policy I02 is to clarify that the whole policy applies to City of York not just part 2.

#### Safeguarding polices (PC17-PC19, PC84-PC88)

29. Proposed changes to Policy S01 and the supporting text clarify the status of the potash and polyhalite areas. Other additional text in the safeguarding section recognises that a pragmatic approach needs to be taken when implementing safeguarding requirements where an overlap with other types of proposed development occurs and emphasises that minerals and waste transport infrastructure is also safeguarded in the Plan.

#### **Development Management Policies (PC20-PC23, PC89-PC97)**

- 30. Many of the proposed changes are to correct typographical errors, provide clarity or more closely reflect the requirements of national policy. Several of the policies have more specific reasons for the proposed changes.
- 31. The proposed change to supporting text to Policy D03 is to reflect the potential for vehicles movements to impact on air quality. The proposed change to the supporting text for Policy D04 is to further clarify the purposes of the AONB designation. The proposed change to the supporting text of Policy D06 is included to reflect the presence of other potentially relevant designations in District local plans and to ensure appropriate links are made. The proposed change to the text in Policy D12 is to provide further flexibility in the policy recognising that all soils could make some contribution to ecological connectivity or carbon storage.

#### Site Allocations (Appendix 1) (PC24-PC26, PC98-PC109)

- 32. The proposed changes to the key sensitivities for sites that are proposed for allocation are to reflect the potential significance of a constraint that has been identified through the site assessment process, such as the proximity of a site of nature conservation interest.
- 33. The changes to development management requirements and site area are a mix of seeking to reduce the potential harm to an identified asset (such as a listed building) and drawing attention to the potential opportunities that may arise through development of a site.

#### Safeguarded Sites (Appendix 2) (PC27-PC39, PC110-PC113)

34. The changes in Appendix 2 correct typographical errors, provide updated information and add an additional site.

#### Policies Map (PC41-PC42)

35. Proposed changes to the policies map are to correct an omission and to make the text consistent with the text in the Plan.

## How to get involved

36. Representations submitted at this stage must only be made against the Addendum of Proposed Changes and on grounds of legal compliance or soundness (see below) and be supported with evidence to demonstrate why these tests have not been met. Any representations received will be considered by the inspector as part of the examination in public.

#### **Legal Compliance**

37. To be legally compliant the Joint Plan has to be prepared in accordance with the Duty to Cooperate and legal and procedural requirements including the 2011 Localism Act and Town and Country Planning (Local Planning) (England) Regulations 2012 (as amended).

#### **Tests of Soundness**

- 38. The National Planning Policy Framework states that a Local Plan should be:
  - Positively prepared the plan should be based on a strategy which seeks to meet objectively assessed development and infrastructure requirements, including unmet requirements from neighbouring authorities where it is reasonable to do so and consistent with achieving sustainable development;
  - Justified the plan should be the most appropriate strategy, when considered against the reasonable alternatives, based on proportionate evidence;
  - Effective the plan should be deliverable over its period and based on effective joint working on cross-boundary strategic priorities; and
  - Consistent with national policy the plan should enable the delivery of sustainable development in accordance with the policies in the Framework.
- 39. The Addendum of Proposed Changes and supporting documents, as well as full details of how to make representations on the Addendum, are available on our website:

  www.northyorks.gov.uk/mwconsult. Paper copies of the documents will be available to view at Council offices and libraries throughout North Yorkshire and the City of York.
- 40. We recommend that you use the response form provided as this will enable us to record your representations correctly, which is particularly important at this stage. All representations should relate to, and include within the response, a Proposed Change (PC) number to ensure the representation is recorded against the correct text.
- 41. You can send us your completed response form either by post to:

Minerals and Waste Joint Plan Team Planning Services Business and Environmental Services North Yorkshire County Council County Hall, Northallerton DL7 8AH

Or by email to: <a href="mailto:mwjointplan@northyorks.gov.uk">mwjointplan@northyorks.gov.uk</a>

42. The closing date for representations is 5pm on 6<sup>th</sup> September 2017.

# 43. PLEASE NOTE THAT WE ARE UNABLE TO ACCEPT REPRESENTATIONS RECEIVED AFTER THE DEADLINE.

44. If you would like to speak to someone about the Addendum of Proposed Changes please contact us using the contact details below:

North Yorkshire County Council: Tel: 01609 780780

City of York Council: Tel: 01904 552255

North York Moors National Park Authority: Tel: 01439 772700

# Addendum of Proposed Changes to Publication Draft of the Minerals and Waste Joint Plan

Key

Example: New Text
Example: Deleted Text

**Example:** Text in bold is Policy wording

Part A - Proposed changes initiated by the Local Planning Authorities

PC	Page	Policy Ref/Paragraph	Change proposed	Reason
No.	Number	Number/Reference		
		point		
PC01	2,3	Sub-heading 'About this	Delete sub-heading About this Document and all subsequent text on pages	To reflect the closure of the
		Document'	2 and 3.	publication phase of the Plan
PC02	25	Para. 2.54 16 <sup>th</sup> line	were publis <u>ih</u> ed by	To correct a typographical error
PC03	78	Para. 5.108 2 <sup>nd</sup> line	Please note that the references to 'DECC' in Figure 13 should now be read	To correct a typographical error
			as references to DBEIS as its successor	
PC04	84	Policy M16 d) i) 3 <sup>rd</sup> line	the policies map or is are otherwise considered	To correct a typographical error
PC05	86	Para. 5.121 5 <sup>th</sup> sentence	reference to their special qualities can be found in the relevant	To correct a typographical error
			mManagement Plan for the area.	
PC06	87	Para. 5.125 5 <sup>th</sup> Sentence	This includes the need to take account of any Impact Risk Zones identified	To correct a typographical error
			by Natural England for SACs, SPAs, Ramsar sites and SSSSIs, via the	
			requirements	
PC07	102	Potash, Polyhalite and Salt	Replace section heading Potash, Polyhalite and Salt with Potash and Salt	For consistency with proposed
		Section		modifications to paras. 5.171 and
				5.172
PC08	102	Para 5.171	Replace current para. 5.171	To clarify terminology relevant to
			" There are various forms of potassium bearing minerals which can be	potash and salt mineral resources
			mined for potash including sylvinite, polyhalite and carnalite. Potash is	

			strategic transport prospectus) and the York and North Yorkshire & East	
			Riding Local Enterprise Partnerships (within its strategic economic plan)	
			have identified the need to realign the A59 road at Kex Gill, near	
			Blubberhouses quarry, as a key strategic priority. The existing alignment	
			of the A59 in the Kex Gill area is subject to poor land stability issues,	
			resulting in several road closures taking place on this regionally	
			important strategic trans Pennine route over the past 15 years.	
			A definitive proposed realignment is not yet available and there is no	
			safeguarded route. Work is currently on going identifying options,	
			however there is potential for this project to overlap with the	
			Blubberhouses quarry site. In this scenario there would be a need to	
			ensure that the potential for conflict between road realignment and the	
			quarry is reflected in design of both schemes and the potential for any	
			cumulative impact taken into account where necessary.	
PC54	75	Para. 5.93 2 <sup>nd</sup> sentence	Revise 2 <sup>nd</sup> sentence: This is a highly relevant issue for the Plan area	To reflect the fact that PEDL
			following the announcement by Government in late 2015 of new oil and	licenses are now awarded by the
			gas exploration and development licences	Oil and Gas Authority
PC55	75	Para. 5.94 1 <sup>st</sup> sentence	Revise 1 <sup>st</sup> sentence: The Government Oil and Gas Authority awards PEDLs	To reflect the fact that PEDL
				licenses are now awarded by the
				Oil and Gas Authority
PC56	78	Para. 5.107 1 <sup>st</sup> bullet	Revise last sentence of 1 <sup>st</sup> bullet point: For unconventional hydrocarbons,	To clarify that it is aspects of
			exploratory drilling activity may take considerably longer, especially	unconventional gas development
				other than drilling which may
				mean that development activity
				takes place over longer periods
PC57	78	Para. 5.107 3 <sup>rd</sup> bullet	Revise last sentence of 3 <sup>rd</sup> bullet point: The production stage <u>may involve</u>	To clarify the expected nature of
			re-fracturing of existing wells and is likely to require the periodic	development at production stage
			maintenance of wells, which may require use of drilling equipment.	
PC58	80	Para. 5111	Add new text at end of para. 5.111:	To provide further clarification of
			appropriately located. Hydrocarbon development typically involves	the expected nature of
			temporary and intermittent activity particularly during the early stages of	development that could come

			development. Depending on the nature of the development, it is likely	forward
			that there will generally be a lesser degree of activity during any	
			production phase.	
PC59	81	Para. 5.112	Add new text after end of 5 <sup>th</sup> sentence:	To clarify the important
			health and safety. The Environment Agency has an important	regulatory role of the
			regulatory role in relation to the management of returned water and	Environment Agency in this
			Naturally Occurring Radioactive Materials (NORM). In accordance with	matter
PC60	81	Para. 5.116 2 <sup>nd</sup> line	Replace reference to DBEIS in 2 <sup>nd</sup> line with Oil and Gas Authority	To correct a factual inaccuracy
PC61	83	Para. 5.118	Revise para. 5.118: Planning guidance and case law makes clear that	To more closely align the text
			Minerals Planning Authorities do not need to carry out their own	with national policy and guidance
			assessments of potential impacts which are controlled by other	
			regulatory bodies. focus on the control of processes or emissions	
			themselves where these are subject to approval under pollution control	
			<u>regimes.</u> It states that they can determine planning applications having	
			considered the advice of those the relevant regulatory bodies without	
			having to wait for other approval processes to be concluded.	
PC62	83	Para. 5.119	Revise para. 5.119 d): 'Conventional hydrocarbons' include oil and gas	To clarify the distinctions
			found within geological 'reservoirs' with relatively high	between development activity
			porosity/permeability, extracted using conventional drilling and	associated with conventional and
			<del>production techniques</del> .	unconventional resources
			Revise para. 5.119 e): 'Unconventional hydrocarbons' include	
			hydrocarbons such as coal bed and coal mine methane and shale gas,	
			extracted using unconventional techniques, including hydraulic fracturing	
			in the case of shale gas, as well as the exploitation of in-situ coal seams	
			through underground coal gasification.	
			Revise para. 5.119 g): In planning terms it is <u>considered that relevant</u>	
			distinctions can be drawn between the specific nature and/or scale of	
			activities associated with certain stages of development for conventional	
			hydrocarbons and those used for unconventional hydrocarbons. These	
			differences may include the potential requirement for a larger number of	
			well pads and individual wells, the volume and pressures of fluids used	

			for any hydraulic fracturing processes and the specific requirements for	
			any related plant and equipment and the management of related wastes.	
			important to distinguish between:	
			i)—The use of unconventional techniques to extract hydrocarbons	
			such as hydraulic fracturing, underground gasification and coal	
			bed methane extraction: and	
			The use of more conventional, less complex drilling and production	
			techniques to extract hydrocarbons	
DCC3	0.0	Daws 5 422	'	T
PC63	86	Para. 5.122	ii) Revise para. 5.122: While the Infrastructure Act 2015 and	To more accurately reflect the
			secondary legislation address hydraulic fracturing which occurs	current regulatory position
			underground, the Government has also consulted on introduced	relating to the Government's
			further restrictions, in the form of a prohibition on high-volume	Surface Protections for hydraulic
			hydraulic fracturing operations from taking place being carried out	fracturing
			from new or existing wells that are drilled at the surface in	
			specified protected areas <del>, although they are not yet in force</del> . As	
			proposedThe restrictions would will principally affect apply to	
			surface development for unconventional hydrocarbons involving	
			high volume hydraulic fracturing that is used for the carrying out	
			of "associated hydraulic fracturing" the definition of which is	
			contained in section 4B(1) of the Petroleum Act 1998. The	
			Government has stated that, in addition, these restrictions will	
			apply where an operator is required to get consent from the	
			Secretary of State for hydraulic fracturing that is not "associated	
			hydraulic fracturing", and that the Secretary of State intends to	
			require that such consent be obtained for operations which use	
			more than 1,000 cubic metres of fluid at any single stage, or	
			expected stage, unless an operator can persuasively demonstrate	
			why requiring such consent would not be appropriate in their	
			<u>case.</u> The areas <del>proposed for protection</del> <u>protected</u> through this	
			means are National Parks, AONBs, World Heritage Sites,	
1			Groundwater Source Protection Zone 1, SSSIs, Natura 2000 sites	

PC64	86	Para. 5.123 3 <sup>rd</sup> sentence	(SPAs and SACs) and Ramsar sites. Although these areas all benefit from strong national policy protection in their own right, the proposed restrictions would do not, in themselves, constitute planning policy as they would will be implemented though the oil and gas licensing regime.  Furthermore, whilst the proposed surface restrictions would will provide	To more accurately reflect the current regulatory position relating to the Government's
				Surface Protections for hydraulic fracturing
PC65	86	Para. 5.124 1 <sup>st</sup> sentence	An additional consideration is that the new Regulations and proposed surface protections restrictions would will only apply to	To more accurately reflect the current regulatory position relating to the Government's Surface Protections for hydraulic fracturing
PC66	86	Para. 5.124	Revise last sentence of para. 5.124 and add new text at end: Similarly, it is considered that where hydraulic fracturing is proposed for the purposes of supporting the production of conventional gas resources, there is potential for this to give rise to a generally similar range of issues and potential impacts, although it is acknowledged that fracturing for stimulation of conventional gas production would be likely to involve generally lower volumes and/or pressures. In these circumstances it is therefore appropriate that such development is subject to the same policy approach. However, it is not the intention of the Mineral Planning Authorities to unreasonably restrict activity typically associated with production of conventional resources, which is a well-established industry in the Plan area and they will therefore apply the policy accordingly and reasonably based on the specific circumstances of the proposal under consideration this should be subject to the same policy approach that is applied to hydraulic fracturing for unconventional gas, as the range of issues and potential impacts are likely to be similar.	To clarify the intended approach and ensure appropriate flexibility in the Plan

PC67	87	Para. 5.127 15 <sup>th</sup> line	Revise 7 <sup>th</sup> sentence: Such equipment may only be present on site for	To reflect the potential position
			relatively short periods, or potentially a number of months, or	
			intermittently over a period of years at established well pads where	
			successive wells are drilled or refracturing of existing wells takes place.	
PC68	88	Para. 5.130	Add new text at end of para. 5.130: In some parts of the Plan area	To reflect the presence of other
			affected by PEDLs, areas of locally important landscapes have been	potentially relevant designations
			identified in District and Borough local plans. Where these continue to	in district local plans and to
			form part of the statutory development plan, and are relevant to a	ensure that appropriate links are
			proposal which falls to be determined by North Yorkshire County Council	made
			as Minerals and Waste Planning Authority, regard will be had to the	
			requirements of any associated local plan policy.	
PC69	88	Footnote 16	Revise text of footnote 16: For the purposes of interpreting this and	To further clarify the intended
			other Policies in the Pplan, the term 'local communities' includes	approach
			residential areas as well as residential institutions such as	
PC70	89	Policy M17 2) ii) a)	Revise text: The proximity of a proposed new well pad site to other	To clarify the proposed approach
			existing, <del>planned</del> <u>permitted</u> or unrestored well pads,	
PC71	91	Para. 5.131 9 <sup>th</sup> line	Insert new sentence after ' movements.': Vehicle movements also	To reflect the potential for
			have the potential to impact on air quality, particularly in locations	vehicle movements to impact on
			where Air Quality Management Areas have been identified and this will	air quality
			also be a relevant consideration in identifying suitable traffic routes, via a	
			<u>Transport Assessment.</u> It is therefore	
PC72	92	Para 5.137	Revise 1 <sup>st</sup> sentence and add new sentence between 1 <sup>st</sup> and 2 <sup>nd</sup>	To clarify the approach to
			sentences: To give an indication at this stage, however, it is considered	preventing unacceptable
			unlikely that proposals which would lead to a total development density,	cumulative impact
			including operational and restored sites, of more than 10 well pads per	
			100km <sup>2</sup> PEDL area <del>(pro-rata for PEDLs of less than 100km<sup>2</sup>)</del> would be	
			compatible with the purpose of this element of the policy. Where an	
			area being developed by an operator comprises a PEDL or licence block	
			area of less, or more, than 100km <sup>2</sup> the density guideline will be applied	
			pro-rata.	
PC73	92	Para 5.137 7 <sup>th</sup> line	Revise 2 <sup>nd</sup> sentence: For PEDLs located in the Green Belt or where a	To clarify the approach to

		relatively high concentration of other land use constraints exist, including	preventing unacceptable
		, ,	cumulative impact
		appropriate.	'
93	Para. 5.143	Revise 1 <sup>st</sup> sentence: Whilst oil and gas hydrocarbon development has the	For consistency
		potential	
94	Para. 5.147	Revise text to state: In considering appropriate noise limits at sensitive	To improve consistency with
		receptors, operators will as a minimum be expected to meet the	national policy and guidance
		suggested required limits set out in the NPPF and national Planning	
		Practice Guidance, with the objective of ensuring a high standard of	
94	Para. 5.148 3 <sup>rd</sup> sentence		To more accurately reflect the
		induced are likely to be of very low magnitude, it It will be important to	available evidence
		ensure that development which could give rise to induced seismicity is	
		,	
94	Para. 5.149		To clarify that these issues may
		•	also be relevant to other forms of
			hydrocarbon development
95	Para. 5.151	•	To correct a factual inaccuracy
96	Policy M18 2) i)	· · · · · · · · · · · · · · · · · · ·	To more accurately reflect the
		• • •	relevant regulatory requirements
			relating to decommissioning of
		, · · · · · · · · · · · · · · · · · · ·	wells
		·	
96	Para. 5.153	· · · · · · · · · · · · · · · · · · ·	To clarify that water arising on
		, , ,	site may not always constitute
		,	waste
		surface via a borehole.	
		Revise 4 <sup>th</sup> sentence: Water constituting waste and requiring	
		management as waste Such waste can arise in substantial volumes and	
	94 94 94 95	94 Para. 5.147  94 Para. 5.148 3 <sup>rd</sup> sentence  94 Para. 5.149  95 Para. 5.151  96 Policy M18 2) i)	Para. 5.143  Revise 1 <sup>st</sup> sentence: Whilst oil and gas hydrocarbon development has the potential  Para. 5.147  Revise text to state: In considering appropriate noise limits at sensitive receptors, operators will as a minimum be expected to meet the suggested required limits set out in the NPPF and national Planning Practice Guidance, with the objective of ensuring a high standard of protection for local amenity. Site lighting  Para. 5.148 3 <sup>rd</sup> sentence  Although evidence suggests that any earth tremors that could be induced are likely to be of very low magnitude, it! will be important to ensure that development which could give rise to induced seismicity is located in areas of suitable geology.  Para. 5.149  Revise 1 <sup>st</sup> sentence: The potential for emissions to water or air is also a key issue, particularly for proposals involving hydraulic fracturing hydrocarbon development.  Policy M18 2) i)  Revise 1 <sup>st</sup> sentence in 2 <sup>nd</sup> sentence to DBEIS with Oil and Gas Authority.  Revise text of 2) part i): Following completion of the operational phase of development, or where wells are to be suspended pending further hydrocarbon development, any wells will be decommissioned so as to prevent the risk of any contamination of ground and surface waters and emissions to air; and  Para. 5.153  Revise 1 <sup>st</sup> sentence: A significant issue with hydrocarbon development, particularly development involving hydraulic fracturing, is the need to manage the various forms of waste water that may be returned to the surface via a borehole.  Revise 4 <sup>th</sup> sentence: Water constituting waste and requiring

			other contaminants.	
PC81	97	Para. 5.156 16 <sup>th</sup> line	Revise text: potentially leading to very small scale induced seismic	To clarify the position
			activity (earth tremors). Proposals for this	
PC82	102	Policy M22 2 <sup>nd</sup> para.	Add new sentence at end of 2 <sup>nd</sup> paragraph: the development.	To clarify the proposed policy
			Proposals for new surface development and infrastructure which are	approach in relation to proposals
			considered to represent major development will be assessed against	which are considered to
			the criteria for major development set out in Policy D04.	represent major development
PC83	140	Policy W11 parts 1), 2), 3)	Revise text of part 1) to:	To improve consistency of the
		and 5)	1) Siting facilities for the preparation for the re-use, recycling, transfer	policy with Policy W10
			and treatment of waste (excluding energy recovery or open	
			composting) on previously developed land, industrial and	
			employment land, or at <u>or adjacent to</u> existing waste management	
			sites	
			Make equivalent changes to parts 2), 3) and 5)	
PC84	154	Policy S03 key links to	Add reference in key links: W10	To clarify this important link
		other policies and	,	
		objectives		
PC85	155	Para. 8.30	Revise Para. 8.30 by inserting new text at end of paragraph: It is	To emphasise the need for a
			acknowledged that in some cases, including at the former mine sites in	pragmatic approach to
			the Plan area, there are other extant proposals for redevelopment which	implementing safeguarding
			are matters for determination by the relevant local planning authority	requirements
			and that such proposals could overlap with land proposed for	
			safeguarding in the Joint Plan. In these circumstances the Minerals and	
			Waste Planning Authority will seek to work constructively with the	
			relevant local planning authority and developers to ensure that a	
			proportionate approach to implementing safeguarding of minerals and	
			waste infrastructure requirements is taken.	
PC86	156	Para.8.33	Add new text at end of Para. 8.33: <u>It is recognised that rail transport</u>	To emphasise the need for a
			<u>infrastructure at former mine sites in the Plan area are important for</u>	pragmatic approach to
			their potential to serve other existing or proposed rail-linked uses. It is	implementing safeguarding

			not the intention in safeguarding them for minerals and waste transport	requirements
			to prevent other such beneficial uses from taking place but to ensure	requirements
			that their potential significance in providing opportunities for modal shift	
			in transport of minerals and waste is taken into account in other	
			development decisions. In these circumstances the Minerals and Waste	
			Planning Authority will seek to work constructively with the relevant	
			local planning authority and developers to ensure that a proportionate	
			approach to implementing safeguarding of minerals and waste	
			infrastructure requirements is taken.	
PC87	156	Para. 8.34	Add new sentence at end of Para. 8.34: The East Coast marine Plan	To emphasise the linkage
1 007	150	1 414. 0.34	(Policy PS3) supports the protection and expansion of port and harbour	between marine and terrestrial
			capacity.	planning
PC88	159	Para. 8.47 Safeguarding	Revise 11 <sup>th</sup> bullet point: Applications for development on land which is	To reflect the fact that minerals
PCoo	159			
		exemption criteria list	already allocated in an adopted local plan where the plan took account	and waste transport
			of minerals, and waste and minerals and waste transport infrastructure	infrastructure is also safeguarded
2000	1.5.4		safeguarding requirements	in the plan
PC89	164	Para. 9.16	Revise final sentence: Vehicle movements can have a range of impacts,	To reflect the potential for
			including cumulative impacts, such as on local amenity and in some cases	vehicle movements to impact on
			on the landscape and tranquillity. Air quality can also be adversely	air quality
			affected, particularly in locations where Air Quality Management Areas	
			<u>have been identified</u> and other development management policies in the	
			Joint Plan will therefore be relevant in some circumstances.	
PC90	165	Para. 9.21	Add new text after the end of para. 9.21: The primary purpose of AONB	To further clarify the purposes of
			designation is to conserve and enhance natural beauty. In pursuing the	AONB designation
			primary purpose of designation, account should be taken of the needs of	
			agriculture, forestry and other rural industries and of the economic and	
			social needs of communities. Particular regard should be paid to	
			promoting sustainable forms of social and economic development that in	
			themselves conserve and enhance the environment. Recreation is not an	
			objective of designation, but the demand for recreation should be met so	
			far as this is consistent with the conservation of natural beauty and the	

			needs of agriculture, forestry and other uses.	
PC91	171	Para. 9.42	Add new sentence at end of Para. 9.42: In some parts of the Plan area,	To reflect the presence of other
			areas of locally important landscapes have been identified in other local	potentially relevant designations
			plans. Where these continue to form part of the statutory development	in district local plans and to
			plan, and are relevant to a proposal which falls to be determined by the	ensure that appropriate links are
			relevant minerals and waste planning authority, regard will be had to the	made.
			requirements of any associated local plan policy.	
PC92	167	Policy D05 part 1)	Proposals for minerals development within the York and West	To more closely reflect the
			Yorkshire Green Belts will be supported where it would be consistent	requirements of national policy
			with the purposes of Green Belt identified in national policy and	
			preserve the openness of the Green Belt and, where the proposed	
			development would be is located within the York Green Belt, it would	
			preserve the historic character and setting of York.	
PC93	168	Policy D05 part 2) 2 <sup>nd</sup>	Substantial weight will be given to any harm to the Green Belt and	To more closely reflect the
		paragraph	inappropriate waste development in the Green Belt will only be	requirements of national policy
			<del>permitted in</del> very special circumstances <del>, which must</del> <u>will need to</u> be	
			demonstrated by the applicant in which the harm by reason of	
			inappropriateness, or any other harm, is clearly outweighed by other	
			considerations. order to outweigh harm caused by inappropriateness,	
			or any other harm.	
PC94	179	Policy D09 3) 2 <sup>nd</sup> sentence	Revise 2 <sup>nd</sup> sentence to read: <b>Development which would lead to an</b>	To correct a typographical error
			unacceptable risk of, or be at an unacceptable risk from, all sources of	
			flooding (i.e. surface and groundwater flooding and groundwater	
			flooding from rivers and coastal waters) will not be permitted.	
PC95	183	Policy D10 1) i)	Replace existing text of D10 1) i) with: Applicants are encouraged to	To more closely reflect the
			discuss proposals at an early stage with local communities and other	requirements of national policy
			relevant stakeholders and where practicable reflect the outcome of	
			those discussions in submitted schemes.	
PC96	184	Policy D10 Part 2) viii)	Revise to read: Promoting the delivery of Achieving significant net gains	To clarify the proposed approach
			for biodiversity and the establishment of a which help create coherent	and reflect the diminishing

### Schedule of Additional Changes and Draft Main Modifications to the Publication Draft

It has been accepted by the Inspector that the changes suggested in the "Addendum of Proposed Changes" (July 2017)(CD09) be treated as part of the Plan as submitted for examination, along with the Publication Draft and its Appendices (CD17-21).

The changes identified in this document include those identified in the "Schedule of Further Proposed changes to Publication Draft" (November 2017)(SD01), which were incorporated into "Suggested Main Modifications between Submission and MIQs" (February 2018)(LPA37). LPA37 also included amendments to Tables and other supporting text in the draft plan which arose from the document "Implication of any changes resulting from the North Yorkshire sub region LAA 2017 and Addendum of Proposed Changes to Publication Draft July 2017"(January 2018)(LPA06). Some further changes need to be made to those Tables and supporting text (see the Note LPA/68) and these are incorporated into this Schedule. Also included in this Schedule are modifications identified in the Authorities responses to the MIQs and discussed at the examination hearings.

Two types of change/modification will be listed in this document;

- Additional Changes (AC) this will include corrections to text, typographical errors and any changes which will not influence the policies in the Plan
- Main Modifications (MM) this will include any changes to Policy or supporting text which will have an influence on the Policy.

The 'Stage' column in the table will indicate where the addition/deletion has originated from, the documents will be identified by their library reference or stage of the process:

CD09 - Addendum of Proposed Changes to Publication Draft

LPA37 – Suggested Main Modifications between Submission and MIQs (February 2018)

MIQ - Main Modification suggested by LPA in response to Matters Issues and Questions and included as part of hearing statements

**EiP** – Main Modification suggested by Inspector during hearing sessions

#### Key

Example: New Text
Example: Deleted Text

**Example:** Text in bold is Policy wording **Example:** Suggested during hearing sessions

Example: Suggested Main Modification

				boundary.		
AC24	<mark>77</mark>	5.105	Whilst permission for hydraulic fracturing of an existing gas well near Kirby Misperton was granted in 2016, there is still a high degree of uncertainty about the commercial viability of any resources in this area or the UK generally, and hence the potential scale or distribution of development activity that may come forward. This uncertainty is likely to prevail until further exploration and apprasial activity has taken place.	To provide clarity	EIP	Additional text at request of the Inspector
AC25	<mark>78</mark>	5.109	Revise 2 <sup>nd</sup> last sentence  Although typically 98-99% of the liquid is water, small quantities of chemicals are often added. Operators must demonstrate to the Environment Agency that all the chemicals used in the process are non-hazardous to groundwater.	To provide clarity	EIP	Additional text at request of the Inspector
MM30	81	5.114	Add additional text:  Each proposed development is assessed by the Environment Agency, which regulates discharges to the environment, issues water abstraction licences, and acts as a statutory consultee in the planning process. The Environment Agency has issued guidance which notes that an environmental permit will be required for matters such as the emission of waste gasses, the management of waste above ground and the disposal of waste underground. A permit will also be needed if large quantities of gas are to be flared and for groundwater activities, depending on the local hydrology	To provide clarity	EIP	Additional text at request of the Inspector
MM31	81	5.115	Add additional text:  All drilling operations are subject to notifying the Health and Safety Executive, which will check operators' plans, assess engineering designs and reports and be responsible for checking sites to ensure they meet the requirements of the relevant legislation. The Health and Safety Executive requires that an independent well examiner reviews the design of the well before drilling begins and subsequently monitors its' construction and operation. The drilling	To provide clarity	EIP	Additional text at request of the Inspector

			operations are also regulated by the Oil and Gas Authority who will approve each stage of the progression of the well through their WONS system (Well Operations Notification System).			
MM32	<mark>84</mark> 	<b>5.119</b>	Revise text  To ensure that the local policy approach to hydrocarbon development is as clear as it can be, it is helpful to define some key words and concepts that will be used by the Mineral Planning Authorities when implementing the Joint Plan:	To provide clarity	EIP	Additional text at request of the Inspector
			<ul> <li>a) 'Hydrocarbon development' includes all development activity associated with exploring, appraising and/or producing hydrocarbons (oil and gas), including both surface and underground development.</li> <li>b) 'Surface hydrocarbon development' and 'surface proposals' includes use and/or development of the land surface for the purposes of the exploring, appraising and/or producing hydrocarbons.</li> <li>c) 'Sub-surface hydrocarbon development' and 'sub-surface proposals' includes development taking place below the ground surface for the purposes of exploring, appraising and/or producing hydrocarbons.</li> </ul>			
			<ul> <li>d) 'Conventional hydrocarbons' include oil and gas found within geological 'reservoirs' with relatively high porosity/permeability, extracted using conventional drilling and production techniques.</li> <li>e) 'Unconventional hydrocarbons' include hydrocarbons such as coal bed and coal mine methane and shale gas, extracted using unconventional techniques, including hydraulic fracturing in the case of shale gas, as well as the exploitation of in situ coal seams through underground coal gasification.</li> </ul>			
			<ul> <li>f) For the purposes of the Plan 'hydraulic fracturing' includes the fracturing of rock under hydraulic pressure regardless of the volume of fracture fluid used.</li> <li>g) In planning terms it is considered that relevant distinctions can be</li> </ul>			

			with certain stages of development for conventional hydrocarbons and those used for unconventional hydrocarbons. These differences may include the potential requirement for a larger number of well pads and individual wells, the volume and pressures of fluids used for any hydraulic fracturing processes and the specific requirements for any related plant and equipment and the management of related wastes.  important to distinguish between:  i. the use of unconventional techniques to extract hydrocarbons, such as hydraulic fracturing, underground coal gasification and coal bed methane extraction; and:  ii. the use of more conventional, less complex drilling and production techniques to extract hydrocarbons.			
MM33	84	M16 b i)	Provide a definition for 'Historic Character'	Requested by the inspector	EIP	Additional text at request of the Inspector – wording still to be finalised
MM34	84	M16, d) i)	d) All-Additional criterion applying to surface hydrocarbon development:  i) Where proposals for surface hydrocarbon development meet other locational criteria set out in this policy but fall within a National Park or an AONB or the associated visual sensitivity zone around these areas, as 3.5km buffer zone identified on the Policies map, or are otherwise considered to have the potential to cause significant harm to a National Park and/or AONB, applications should must be supported by a detailed assessment of the potential impacts on the designated area(s). unless it	Clarifies the approach to hydrocarbon development in these areas.	LPA37/E IP	Additional text at request of the Inspector

			can be demonstrated that such an assessment is not required taking into account the particular locational circumstances of the proposed site relative to the designated area/s. Where detailed assessment is required this should include an assessment of views of and from the designated area/s. This includes views of and from the associated landscapes from significant viewpoints and an assessment of the cumulative impact of development in the area. Permission will not be granted for such proposals where they would result in unacceptable harm to the special qualities of the designated area(s) or are incompatible with their statutory purposes in accordance with Policy D04.			
MM35	84	M16 and 5.124	Provide a note to explain distinction between conventional and unconventional	Requested by the inspector	EIP	Additional text at
			Provide a note to explain why subsurface development triggers the MDT and provide more information on the straddling applications			request of the Inspector
						<ul><li>wording</li><li>still to be</li></ul>
MM36	86	<mark>5.122</mark>	Revise text:	Requested by the inspector	EIP	finalised  Additional text at
			While the Infrastructure Act 2015 and secondary legislation address hydraulic	mapeeto.		request of
			fracturing which occurs underground, the Government has also <u>introduced</u> consulted on further restrictions, in the form of a prohibition on high volume			the Inspector
			hydraulic fracturing operations from taking place being carried out from new or			
			existing wells that are drilled at the surface in certain specified protected areas, although they are not yet in force. As proposed, The restrictions would apply to			
			will principally affect surface development that is used for the carrying out of			
			"associated hydraulic fracturing" the definition of which is contained in section			
			4B(1) of the Petrolium Act 1998. The Government has stated that, in addition,			
			these restrictions will apply where an operator is required to get consent from the SoS for hydraulic fracturing that is not "associated hydraulic fracturing", and			
			that the SoS intends to require that such consent be obtained for operations			
			which use more than 1,000 cubic metres of fluid at any single stage, or			

			expected stage, unless an operator can persuasively demonstrate why requiring such consent would not be appropriate in their case. for unconventional hydrocarbons involving high volume hydraulic fracturing but not to conventional hydrocarbons development, or development for unconventional hydrocarbons which do not require high volume hydraulic fracturing. The areas proposed for protection protected through this means are National Parks, AONBs, World Heritage Sites, Groundwater Source Protection Zone 1, SSSIs, Natura 2000 sites (SPAs and SACs) and Ramsar sites. Although these areas all benefit from strong national planning policy protection in their own right, the proposed restrictions would do not, in themselves, constitute planning policy as they are proposed to will be implemented through the oil and gas licensing regime.			
MM37	86	5.123	The net effect of the existing restrictions would be to prevent subsurface development involving high-volume hydraulic fracturing at a depth of less than 1,000m below the surface anywhere in the Plan area, and at a depth of less than 1,200m below the surface in some highly protected areas (as indicated in para. 5.121). However, a range of other important types of designation would not be subject to similar legislative protection. Furthermore, whilst the proposed surface restrictions would will provide protection to a range of important designations, albeit not as a matter of planning policy, there are other types of sensitive areas that would not receive equivalent protection.	Requested by the inspector	EIP	Additional text at request of the Inspector
MM38	86	5.124	PC66 form Addendum of Proposed Changes  Revise last sentence of para. 5.124 and add new text at end: Similarly, it is considered that where hydraulic fracturing is proposed for the purposes of supporting the production of conventional gas resources, there is potential for this to give rise to a generally similar range of issues and potential impacts, although it is acknowledged that fracturing for stimulation of conventional gas production would be likely to involve generally lower volumes and/or pressures. In these circumstances it is therefore appropriate that such	Requested by the inspector	EIP	Additional text at request of the Inspector – wording still to be finalised

			development is subject to the same policy approach. However, it is not the intention of the Mineral Planning Authorities to unreasonably restrict activity typically associated with production of conventional resources, which is a well-established industry in the Plan area and they will therefore apply the policy accordingly and reasonably based on the specific circumstances of the proposal under consideration this should be subject to the same policy approach that is applied to hydraulic fracturing for unconventional gas, as the range of issues and potential impacts are likely to be similar.			
			The above revised text does not adequately address the industry concerns, need to review and look at further changes			
MM39	<mark>86</mark>	5.125	Add text to 1 <sup>st</sup> sentence:	Requested by the inspector	EIP	Additional text at
			In view of the limited protection provided by existing and proposed legislation, as well as current uncertainty about the potential scale and geographical distribution of any commercial gas production that may be sought by industry, it is considered important that a comprehensive range of key environmental and other designations in the Plan area are afforded an appropriate degree of protection as a matter of local planning policy— aligning with expressed government policy of seeking to maintain the highest standards.			request of the Inspector -wording still to be finalised
MM40	87	5.126	Revise text:	Requested by the inspector	EIP	Additional text at
			5.126 Mining operations and drilling at any depth would constitute "development" as defined in the Town and Country Planning Act 1990 ("development" means the carrying out of building, engineering, mining or other operations in, on, over or under land, or the making of any material change in the use of any buildings or other land). Where horizontal drilling beneath a National Park is proposed from a location outside the Park, a 'straddling' application to both mineral planning authorities will be required in accordance with the Town and Country Planning Act 1990, Schedule 1, paragraph 1(1)(i). Such a development, which is likely to fall under EIA regulations, involves mineral extraction from a protected landscape and may be			request of the Inspector

			regarded as major development in combination with the wider surface			
			development activity associated with it which could impact on the National			
			Park environment itself. For example, emissions to air and ground and surface			
			water close to the National Park could in turn result in ecological impacts in			
			such a sensitive area, where there are important interactions between ground			
			and surface waters and the heath and moor habitats, which are designated as			
			Special Protection Areas and Special Areas of Conservation for both their			
			vegetation and specific bird species they support As the sub surface			
			protections in the Infrastructure Act and the Onshore Hydraulic Fracturing			
			(Protected Areas) Regulations only refer to high-volume hydraulic fracturing, it			
			is considered that the starting point in local policy is that all applications for			
			appraisal or production of unconventional hydrocarbons within the National			
			Park and AONBs will be considered as major development and should be			
			steered away from these highly protected areas. Further details on how			
			proposals are assessed in terms of the major development test are set out in			
			Policy D04			
			Policy D04.			
			Policy D04.			
NANAA1	07	E 127		Paguacted by	EID	Additional
MM41	<mark>87</mark>	5.127	Policy D04.  Add additional text:	Requested by	EIP	Additional
MM41	87	5.127	Add additional text:	Requested by Inspector	EIP	text at
MM41	87	<mark>5.127</mark>	Add additional text:  A key factor leading to designation of an area as a National Park or Area of		EIP	text at request of
MM41	<mark>87</mark>	5.127	Add additional text:  A key factor leading to designation of an area as a National Park or Area of Outstanding Natural Beauty is the quality of its landscape. These areas benefit		EIP	text at
MM41	87	5.127	Add additional text:  A key factor leading to designation of an area as a National Park or Area of Outstanding Natural Beauty is the quality of its landscape. These areas benefit from a very high degree of protection in national policy, which states that major		EIP	text at request of
MM41	87	<b>5.127</b>	Add additional text:  A key factor leading to designation of an area as a National Park or Area of Outstanding Natural Beauty is the quality of its landscape. These areas benefit from a very high degree of protection in national policy, which states that major development within them should be refused unless there are exceptional		EIP	text at request of
MM41	87	<b>5.127</b>	Add additional text:  A key factor leading to designation of an area as a National Park or Area of Outstanding Natural Beauty is the quality of its landscape. These areas benefit from a very high degree of protection in national policy, which states that major development within them should be refused unless there are exceptional circumstances and the development would be in the public interest. National		EIP	text at request of
MM41	<mark>87</mark>	<b>5.127</b>	Add additional text:  A key factor leading to designation of an area as a National Park or Area of Outstanding Natural Beauty is the quality of its landscape. These areas benefit from a very high degree of protection in national policy, which states that major development within them should be refused unless there are exceptional circumstances and the development would be in the public interest. National Parks and AONBs are very important in contributing to the overall		EIP	text at request of
MM41	87	<b>5.127</b>	Add additional text:  A key factor leading to designation of an area as a National Park or Area of Outstanding Natural Beauty is the quality of its landscape. These areas benefit from a very high degree of protection in national policy, which states that major development within them should be refused unless there are exceptional circumstances and the development would be in the public interest. National Parks and AONBs are very important in contributing to the overall environmental quality, distinctive character and rural economy of the Plan area,		EIP	text at request of
MM41	87	5.127	Add additional text:  A key factor leading to designation of an area as a National Park or Area of Outstanding Natural Beauty is the quality of its landscape. These areas benefit from a very high degree of protection in national policy, which states that major development within them should be refused unless there are exceptional circumstances and the development would be in the public interest. National Parks and AONBs are very important in contributing to the overall environmental quality, distinctive character and rural economy of the Plan area, yet substantial areas of PEDLs are located in them. In some cases, development		EIP	text at request of
MM41	<mark>87</mark>	5.127	Add additional text:  A key factor leading to designation of an area as a National Park or Area of Outstanding Natural Beauty is the quality of its landscape. These areas benefit from a very high degree of protection in national policy, which states that major development within them should be refused unless there are exceptional circumstances and the development would be in the public interest. National Parks and AONBs are very important in contributing to the overall environmental quality, distinctive character and rural economy of the Plan area, yet substantial areas of PEDLs are located in them. In some cases, development outside a National Park or AONB could have an impact on its setting, and		EIP	text at request of
MM41	<mark>87</mark>	<b>5.127</b>	Add additional text:  A key factor leading to designation of an area as a National Park or Area of Outstanding Natural Beauty is the quality of its landscape. These areas benefit from a very high degree of protection in national policy, which states that major development within them should be refused unless there are exceptional circumstances and the development would be in the public interest. National Parks and AONBs are very important in contributing to the overall environmental quality, distinctive character and rural economy of the Plan area, yet substantial areas of PEDLs are located in them. In some cases, development		EIP	text at request of
MM41	<mark>87</mark>	<b>5.127</b>	Add additional text:  A key factor leading to designation of an area as a National Park or Area of Outstanding Natural Beauty is the quality of its landscape. These areas benefit from a very high degree of protection in national policy, which states that major development within them should be refused unless there are exceptional circumstances and the development would be in the public interest. National Parks and AONBs are very important in contributing to the overall environmental quality, distinctive character and rural economy of the Plan area, yet substantial areas of PEDLs are located in them. In some cases, development outside a National Park or AONB could have an impact on its setting, and		EIP	text at request of
MM41	87	5.127	Add additional text:  A key factor leading to designation of an area as a National Park or Area of Outstanding Natural Beauty is the quality of its landscape. These areas benefit from a very high degree of protection in national policy, which states that major development within them should be refused unless there are exceptional circumstances and the development would be in the public interest. National Parks and AONBs are very important in contributing to the overall environmental quality, distinctive character and rural economy of the Plan area, yet substantial areas of PEDLs are located in them. In some cases, development outside a National Park or AONB could have an impact on its setting, and conflict with the statutory purposes of its designation. A particular		EIP	text at request of

		development, such as drill rigs associated with exploration and appraisal, or production wells, may typically be 35-40m in height. Such equipment may only be present on site for relatively short periods, or potentially a number of months, or intermittently over a period of years at established well pads where successive wells are drilled or re-fracturing of existing wells take place. However, where they would be located in close proximity to National Parks or AONBs, they have the potential to cause significant adverse impact on the setting of these important areas. This could include impact on important views to or from the National Park or AONB, or on the dark night skies typically associated with such areas as a result of the need for site lighting during 24-hour operations at some stages of development. Further justification for the protection of the setting of National Parks and AONBs is provided in paras. 9.26 and 9.27.			
MM42 88	5.128	In order to ensure that National Parks and AONBs are provided with a degree of protection commensurate with their significance to the landscape and overall quality of the environment within the Plan area, proposals for surface hydrocarbons development within the visual sensitivity zone of the National Park or AONB a 3.5km zone around a National Park or AONB should be supported by detailed information assessing the impact of the proposed development, including view into and out of on the designated area. including views into and out from the protected area. The Authorities consider that, for development outside the boundary of the designated area, such a requirement is most likely to apply within a 3.5km zone around the boundary, as defined on the Policies Map. This 3.5km zone is based on standard planning practice relating to the assessment of landscape and visual impact for EIA purposes, where it may be justified to 'screen out' consideration of a 35m tall and relatively linear structure beyond a distance of 3.5km from the receptor. The is distance is based on typical planning practice relating to assessment of landscape and visual impact for EIA purposes, where it may be justified to 'screen out' consideration of a 35m tall and relatively linear structure beyond a distance of 3.5km from the receptor. Whilst it is considered that a 3.5km zone	Requested by the inspector	EIP	Additional text at request of the Inspector

			is likely to be adequate to ensure that, in the large majority of cases, the potential for significant impacts is identified and considered, there may be particular circumstances, for example as a result of the local topography, that mean that similar information will be required in respect of proposals beyond the 3.5km zone. Similarly, the particular topography of the landscape surrounding the designated area in places may, within this 3.5km zone, effectively screen the development in views from or towards the designated area and in such cases, such additional assessment and supporting information may not be required. Prospective applicants should seek advice from the relevant Mineral Planning Authority on this matter at pre-application stage.			
MM43	88	5.130	Areas of Heritage Coast have been defined in the Plan area. In these nationally defined non-statutory areas, local planning authorities are required to 'maintain the character of the undeveloped coast, protecting and enhancing its distinctive landscapes and improve public access to and enjoyment of the coast'. Such areas are therefore afforded a relatively high level of significance in national policy terms and it is appropriate to reflect this in the spatial approach and regard will be had to the requirements of any associated local plan policy.	Requested by the inspector	EIP	Additional text at request of the Inspector – wording still to be finalised
MM44	88	M17	Provide more flexibility, review use of 'exceptional circumstances' Provide a note as to why the 500m needs to be retained with supporting evidence to form a view on soundness	Requested by the inspector	EIP	Additional text at request of the Inspector wording still to be finalised
MM45	<mark>89</mark>	M17	M17 1) iii) revise wording to read via underground pipeline where practicable andof water where practicable and having regard to the nature of proposals and cross reference to	Requested by the inspector	EIP	Additional text at request of the Inspector

MM46	90	M17	other policies  M17 3)  Revise wording to add flexibility to look at individual circumstances not limited to school holidays, e.g. agreeing to a TMP which takes into account seasonal variation and other considerations.	Requested by the inspector	EIP	<ul> <li>wording</li> <li>still to be</li> <li>finalised</li> <li>Additional</li> <li>text at</li> <li>request of</li> <li>the Inspector</li> <li>wording</li> <li>still to be</li> <li>finalised</li> </ul>
MM47	<b>95</b>	M18	Provide additional text to M18 1) i) to provide clarity by referring to there being adequate capacity for the waste	Requested by the inspector	EIP	Additional text at request of the Inspector wording still to be finalised
MM48	<mark>96</mark>	M18	Clarify position on decommissioning and sub surface restoration and clarify text in M18 and link with text in para 5.151	Requested by the inspector to provide consistency with explanatory text	EIP	Additional text at request of the Inspector wording still to be finalised
AC26	96	M18, Key links to other relevant policies and objectives	Amend Key Links section to include: W08	Reflects the links between Part 1) of Policy M18: Waste Management and reinjection of wells and Policy W08: Managing waste water and sewage sludge.	LPA37	

MM49	98	5.159	Possibly add wording to 5.159 to explain that waste water management is subject to other regulatory controls and that the LPA will work with those other bodies.	To provide clarity	EIP	Additional text at request of the Inspector wording still to be finalised
AC27	99	Figure 16	Amend Plan to reflect the extended boundary of Yorkshire Dales National Park.	Reflects the change in the YDNP boundary.	LPA37	
MM50	100	M20	Add wording about climate change – may be an overarching policy rather than adding text into individual policies.	To make sure climate change is taken into account	EIP	Additional text at request of the Inspector wording still to be finalised
AC28	102	5.171	There are various forms of potassium bearing minerals which can be mined for potash including sylvinite, polyhalite and carnalite. Potash is mainly used as a fertiliser. Rock salt may occur in association with potash and is commonly used for de-icing roads. Both potash and salt occur at substantial depths below the eastern part of the plan area, where existing extraction takes place. Identified resources lie mainly beneath the North York Moors National Park. Potash is the generic term for potassium bearing minerals and has an important economic value for fertiliser. Within the Plan area it takes the form of sylvinite, which can be processed to create 'muriate of potash', and polyhalite, which although lower in terms of potassium content, also includes other important plant nutrients, particularly sulphur. Rock salt may occur in association with potash and is commonly used for de-icing roads. Both potash and salt occur at substantial depths below the eastern part of the Plan area, where existing extraction takes place. Identified resources lie mainly beneath the North York	Text for clarification	EIP	

MM73 AC55	157	S05 S06	Revise Policy:  Add in additional criterion relating to 'lack of viability'  Revise 1 <sup>st</sup> sentence of the Policy:  Where development, other than exempt development as defined in the Safeguarding Exemption Criteria list, as set out in paragraph 8.47, is proposed	Requested by the inspector  To provide a cross reference to location of exemptions list	MIQ/EIP	Additional text at request of the Inspector - wording still to be finalised Additional text into Policy at request of the Inspector
AC56	159	8.47, Safeguarding exemption criteria list (Italics: PC88 in the Addendum of Proposed Changes to Publication Draft (July 2017))	Revise 12 <sup>th</sup> bullet point:  Applications for development on land which is already allocated in an adopted local plan where the plan took account of minerals, waste and minerals and waste transport infrastructure safeguarding requirements, or, in the case of an emerging local plan allocations, where the Minerals and Waste Planning  Authority has raised no safeguarding concerns during consultation on the emerging plan allocation	To clarify that the Safeguarding Exemption Criteria list includes reference to allocations in emerging local plans, in addition to those that are adopted.	LPA37	
MM74	<mark>160</mark>	D01	Policy not required, but leaving it in does not make the Plan unsound. LPAs to take a view whether to leave in or take out	Only MM if removed	EIP	Inspector raised as a consideratio n – still to be decided
MM75	<mark>161</mark>	D02	Revise Part 1) of the Policy:	Change of text to include local	MIQ/EIP	Additional text into
			1) Proposals for minerals and waste development, including ancillary	communities and		Policy at

			which were important reasons for its designation.			
MM79	168	D05	Revise 2 <sup>nd</sup> Para of Part 2) of the Policy:  Substantial weight will be given to any harm to the Green Belt and inappropriate waste development in the Green Belt will only be permitted in very special circumstances, which must will need to be demonstrated by the applicant, in which the harm by reason of inappropriateness, or any other harm, is clearly outweighed by other considerations. order to outweigh harm caused by inappropriateness or and any other harm.	To provide consistency with National policy	MIQ/EIP	Additional text into Policy at request of the Inspector
MM80	169	D05	Proposals for waste development in the Green Belt, including new buildings or other forms of development which would result in an adverse impact on the openness of the Green Belt or on the purposes of including land within the Green Belt, including those elements which contribute to the historic character and setting of York, that include the construction of new buildings in the Green Belt will be considered inappropriate.  Substantial weight will be given to any harm to the Green Belt and inappropriate waste development in the Green Belt will only be permitted in very special circumstances, which must will need to be demonstrated by the applicant, in which the harm by reason of inappropriateness, or any other harm, is clearly outweighed by other considerations order to outweigh harm caused by inappropriateness, or any other harm.  Proposals for other forms of waste development which would result in an adverse impact on the openness of the Green Belt or on the purposes of including land within the Green Belt, including those elements which contribute to the historic charater and setting of York, will only be permitted	To provide consistency with National policy	MIQEIP	Additional text at request of the Inspector

			in very special circumstances, which must be demonstrated by the applicant, in which the harm is clearly outweighed by other considerations.  The following forms of waste development will be appropriate may be permitted in the Green Belt provided they preserve the openness of the Green Belt and do not conflict with the purposes of including land in the Green Belt, including those elements which contribute to the historic character and setting of York:  i) open windrow composting; ii) individual farm-scale on-farm composting and anaerobic digestion; iii) recycling of construction and demolition waste in order to produce recycled aggregate where it would take place in an active quarry or minerals transport site and is linked to the life of the quarry or site; iv) short term waste sorting and recycling activity in association with, and on the same site as, other permitted demolition and construction activity; v) recycling, transfer and treatment activities at established industrial and employment sites in the Green Belt where the waste development would be consistent with the scale and nature of other activities already taking place at the site; vi) landfill of quarry voids including for the purposes of quarry reclamation and where the site would be restored to an after use compatible with the purposes of Green Belt designation; vii) small scale deposit of inert waste for agricultural improvement purposes or the improvement of derelict or degraded land; and viii) continued activities within the footprint of established waste sites in the Green Belt.			
MM81	<b>170</b>	9.35	Revise text  In order to provide local guidance on this matter, the policy identifies a number of types of waste management activities and types of locations where waste development may be appropriate permitted, provided that openness is	To be consistent with change in policy D05	<mark>EIP</mark>	Additional text at request of the Inspector

			maintained and the development would be consistent with the purposes for			
			which the land is included in the Green Belt.			
MM82	173	D07	Revise Policy	Policy redrafted to	MIQ	Additional
				provide more clarity		text into
		3	1) Proposals will be permitted where it can be demonstrated that, <a href="having">having</a>			Policy at
			taken into account any proposed mitigation measures, there will be no			request of
			unacceptable impacts on biodiversity or geodiversity. , including on			the Inspector
			statutory and non-statutory designated or protected sites and features,			
			Sites of Importance for Nature Conservation, Sites of Local Interest and			
			Local Nature Reserves, local priority habitats, habitat networks and			
			species, having taken into account any proposed mitigation measures.			
			The level of protection provided to international, national and locally			
			designated sites are outlined in parts 2) to 8) below.			
			2) A very high level of protection will be afforded to sites designated at an			
			international level, including SPAs, SACs and RAMSAR sites. Development			
			which would have an unacceptable impact on these sites will not be			
			permitted.			
			3) Development which would have an unacceptable impact on the notified			
			special interest features of a SSSI or a broader impact on the national			
			network of SSSIs will only be permitted where the benefits of the			
			development would clearly outweigh the impact. For the loss or			
			deterioration of ancient woodland or aged or veteran trees, will only be			
			permitted where both the need for, and the benefits of the development			
			would clearly outweigh the impact or loss.			
			4) Where development would be located within an Impact Risk Zone defined			
			by Natural England for a SPA, SAC, RAMSAR site or SSSI, and the			
			development is of a type identified by Natural England as one which could			
			potentially have an adverse impact on the designated site, proposals			
			should be accompanied by a detailed assessment of the potential impacts			

AC68	Policies Map	Revise MJP11, MJP17 and WJP22 site allocation boundaries, and safeguarded Showfield Lane waste facility on the interactive map	To reflect change in boundaries for these sites	MIQ/EIP	To provide accurate site boundaries at request of the Inspector
AC69	Policies Map	Revise MJP11, MJP17 and WJP22 site allocation boundaries and add in Allocations for WJP01 and MJP15 as well as safeguarded Showfield Lane waste facility on paper version of the following maps:  Aerodrome Safeguarding - Policy No. = D10 Agricultural Land Classification - Policy No. = D12 Coal Mining Development Referral Area - Policy No. = D13 Water Environment including Flood Risk - Policy No. = D09 PEDL licences - Policy No.s M16, M17 & M18 Environmental and Historic Designations - MAP FIVE Environmental and Historic Designations - MAP SIX Environmental and Historic Designations - MAP EIGHT Minerals Resource Safeguarding Maps - MAP 5 Minerals Resource Safeguarding Maps - MAP 6 Minerals Resource Safeguarding Maps - MAP 8	To reflect change in boundaries for these sites	MIQ/EIP	To provide accurate site boundaries at request of the Inspector
AC70	Policies Map	Revise title on 4 <sup>th</sup> page of the paper version (CD23):  Coal Mining Development Referral Area Development High Risk Area =— Policy Ref No. D13	Corrected for accuracy	MIQ	Revised text at request of the Inspector
AC71	Policies Map	Add in PEDL 258 onto hydrocarbon layer	Corrected for accuracy	EIP	